


2022-26

Including 2022-23 Operational Plan





Statement of Recognition

Council values the unique status of Aboriginal people as the original owners and custodians of lands and waters, including the land and waters of Penrith City.

Council values the unique status of Torres Strait Islander people as the original owners and custodians of the Torres Strait Islands and surrounding waters.

We work together for a united Australia and City that respects this land of ours, that values the diversity of Aboriginal and Torres Strait Islander cultural heritage and provides justice and equity for all.

About this document

This document, Council's Delivery Program 2022-26, sets out our role in delivering the five Outcomes our community told us will improve Penrith as a place to live, work and visit over the next four years. It includes our annual Operational Plan and budget as an appendix, and details the services, activities and projects we will deliver, our works programs and how we will measure our performance to ensure we're delivering the right services the best way we can.

We will report publicly on our progress against this program every six months to make sure we stay on track.



NICE (Nations in Cultural Exchange) project celebration Kingswood Park, February 2021. Photo courtesy of Jordan Wheatley.



A message from

the General Manager

I'm excited and proud to be presenting Council's Delivery Program for the next four years. The program of work outlined in this document is of a scale and scope which has never been seen before in Penrith. It corresponds and complements the immense activity unfolding across our region, where significant investment by both the Federal and State governments is delivering once in a generation infrastructure. Soon Penrith will have an international airport on our border and a metro rail line connecting St Marys to the airport, and the world, from day one of operations in 2026.

It's a thrilling time to be in Penrith. I'm proud to be leading an innovative organisation that will deliver projects and programs that will transform our region in a balanced and considered way. Our vision is to blend sophisticated cosmopolitan living with our natural beauty and resources, to make Penrith the most livable city in the state.

Council is at the forefront of these changes. Our Delivery Program sets out what we will do in the next four years to achieve the outcomes of the Penrith Community Strategic Plan. This ensures Council is and stays on track to deliver quality services and infrastructure.

Based on extensive community feedback, as part of the Penrith Community Strategic Plan, Council's Delivery Program brings to life the vision and aspirations our community has for our City. We've heard that our community wants us to ensure that sensitive growth and progress occur to provide more jobs closer to home, access to housing options, and better transport links. That we reflect and preserve what makes us unique while building strong City Centres with a renewed focus on reimagining the vision for St Marys. And that actions by Council continue to build environmental sustainability and resilience into everything we do. Through betterbuilt design with increased tree planting and improved energy and waste solutions, to make our City sustainable for generations to come.

Our community has told us they want a stronger local economy that connects education to employment so that we can lead the way in home-grown talent for the jobs of the future. With improved livability making it easier to get around by car, bike, public transport or walking where quality open space is accessible and getting outdoors to walk, play and connect is encouraged.

We already have many city-shaping projects underway to increase our livability and local economy. From Regatta Park along the Nepean River to Gipps Street Recreational Precinct at Claremont Meadows, green space, quality commercial spaces for businesses to thrive, and more car parking are just some of the projects that will be delivered in the next four years.

While Council can act on some of these things, we also need the support of other levels of government and sections of the community. Council will continue to advocate strongly for what our City needs, such as safe evacuation routes, like the Castlereagh Connection, and State arterial road improvements, including the Werrington Arterial Stage 2, the missing link in our local road network.

There will be many opportunities for you to have your say and help us shape the future of Penrith; I'd like to encourage you all to get involved and to be part of the conversation as our City transforms.

Warwick Winn General Manager





Contents

statement of Recognition	
About this Document	2
A message from the General Manager	3
Our Mission and Values	6
Our Customer Promise and Community Vision	7
Our Penrith	8
Our Councillors	11
Our Councillor Priorities	12
Organisational structure	18
Our Areas of Operation and Our Services	19
Strategic Planning Framework	20
Reporting in the Delivery Program	22
Principal Activities	25
Appendix 1 – 2022-23 Operational Plan	44
Appendix 2 - Budget and Revenue Policies and Statements	60
Glossary	100
Interpreting Assistance	103

Our Mission

We will...

Deliver the services, facilities and infrastructure that our community needs

Maintain our long term financial sustainability

Work with our community and partners to achieve more than we can alone

Provide an excellent customer experience to everyone who contacts us

Value and engage our staff

Our Values

In addition to our Code of Conduct, Council has adopted Values to guide our behaviour in the workplace and how we relate to our work colleagues, our customers, our communities, and our stakeholders.

Our Values and Behaviours are:

We show respect

We are accountable

We encourage innovation

As an organisation, we strive to reflect these in our day to day work, making our workplace more enjoyable and productive.



Our Customer Promise

We put customers at the heart of everything we do. When we work with you and each other we will...



BE PROACTIVE

We will be friendly, professional and show initiative.



KEEP IT SIMPLE

We will offer clear, consistent and accurate information and services, which are easy for everyone to access.



BUILD RESPECTFUL RELATIONSHIPS

We value relationships and diversity. We will respect your individual situation.



LISTEN AND RESPOND

We will listen to you and seek to understand your needs. We will be honest, accountable and follow through, so you know what to expect and when.



Our Penrith

POPULATION

219,685

2022 ESTIMATE

289,142

2036 PROJECTION

404 Km sq

Sydney's CBD

For every 100 residents

- 15 Children (0-9)
- Teenagers (10-19)
- Adults (20-65) Median age 34
- 12 Seniors (65+)

4. original o

Ab<mark>original a</mark>nd Torres Strait Islander

> Born Overseas

Spe

20 A X Peak a language

Speak a language at home other than English

HOUSEHOLDS

81,911 109,996

2022 ESTIMATE 2036 PROJECTION

Volunteers

- Live with a profound or severe disability
- Live with a mild or moderate disability



For every 100 households

- 51
 - Families with children

22

- Families without children
- One person households
 - 6 Group and other households

80 444444 08

Seperate houses

15

Medium density

- 4 High density
- 1

Caravan, cabin or other

25 Fully owned

39 Mortgage

29 Renting

COUNCIL

Councillors



wards



Suburbs







Car parks

Childcare educational services







of local bushland maintained

of Aquatic and Leisure **Venues**

Electric Vehicles Community centres



Libraries serving over 400,000 annual visitors



Inclusive playspaces



tonnes of CO2e saved since 2010

Mobile

playvan

Fitness equipment

locations

Solar PV systems

3 ☼ 45,090_{M²} **Synthetic fields**

Off leash dog parks Skate facilities

For every 100 residents

Have motor vehicles

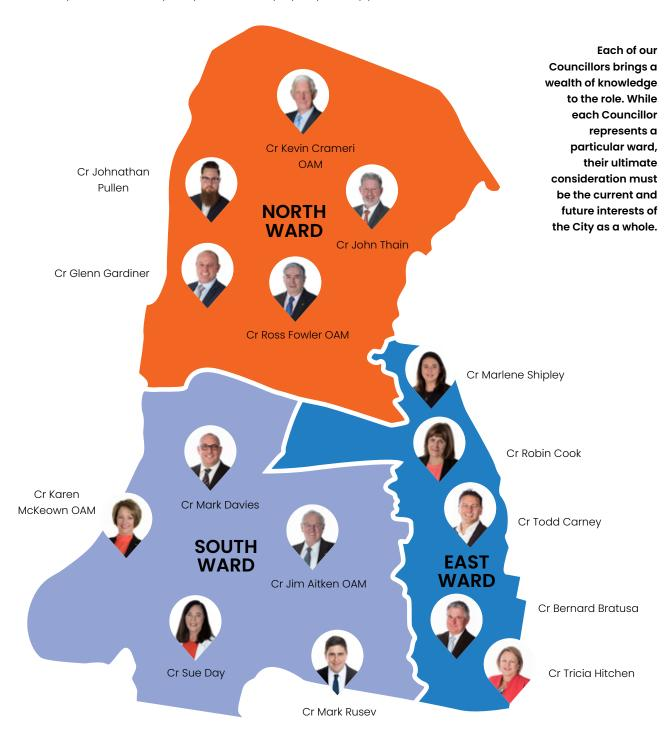
Have internet access



Our Councillors

The Penrith Local Government Area (LGA) is made up of three wards, with five Councillors representing each ward. Our current Councillors were elected in December 2021. Together, the 15 Councillors represent the interests of our community and the Penrith region.

They will serve until the next Local Government elections in September 2024. A new Mayor is elected every two years and a Deputy Mayor every year.



Our Councillor Priorities

As part of preparing the 2022-2026 Delivery Program our Councillors identified six key focus areas and priority projects for delivery by June 2026.

Key Focus Areas





SUSTAINABILITY AND RESILIENCE

Recent natural disasters and increasing temperatures are stark reminders of the need to adapt and strengthen our city's resilience to climate risks. Our community is vulnerable now and in the future to the effects of drought, flooding and bushfires. Every year Penrith swelters through its summers, and they are getting hotter. Our growing city means the demand for energy, water and the generation of waste is increasing. We need to manage our natural hazards, cool our urban spaces and become more resource efficient to create a more liveable city.

Over the next 4 years Council will engage in activities that will:

- ensure that urban design both built and natural is sustainable
- increase tree planting and landscaping and develop 'cool' infrastructure to reduce the heat island effect
- explore alternative energy and waste solutions and encourage water capture and storage methods in new developments
- improve climate resilience in response to flooding and bushfires through knowledge building, advocacy and floodplain and stormwater management.

A VISION FOR ST MARYS

With a significant amount of Government investment in infrastructure, such as the Aerotropolis and Sydney Metro Western Sydney Airport, comes the opportunity to rethink the role and function of our centres.

The delivery of a new metro station by 2026 is a catalyst for sustainable growth, prosperity and investment in St Marys. Council is preparing for these changes by developing a strategic planning pathway to guide the development of the Town Centre in the medium to long term.

The principle aim is to stimulate business and visitor activity to enliven St Marys as a vibrant heart of the district, providing diverse experiences and services in a friendly atmosphere.

Council's objectives include making St Marys:

- a cultural destination that celebrates its local character
- a community meeting place for all ages
- a major transport hub
- an attractive place to live for a variety of lifestyles
- · an active night-time entertainment precinct
- a local hub for learning and creative activities
- an access point to natural surroundings.





GROWING THE ECONOMY

Penrith already has a diverse range of jobs available, however as our population grows we need to ensure that the number of jobs in our city grows too.

Our key centres in Penrith and St Marys and our health and education precinct, The Quarter, currently provide most of our jobs but with significant infrastructure, such as the Aerotropolis soon to transform and reshape our city and expected to provide over 200,000 jobs, new opportunities and industries will emerge across the LGA. An international airport on our doorstep will grow our tourism economy which brings many benefits and supports an active night-time economy, adventure capital status as well as hospitality, arts and cultural industries.

Council is well positioned to grow and support a thriving local economy. Our priorities are to:


- support the planning of the Western Sydney
 Aerotropolis and work with the Western Sydney
 Planning Partnership to deliver precinct planning
 of the initial and remaining precincts.
- enhance and grow Penrith's Economic Triangle framed by Penrith, St Marys and the planned airport.
- reinforce 'The Quarter' as a specialised health, education, research and technology precinct.
- promote Penrith as a place to live, visit through city marketing and economic development initiatives.
- confirm Penrith as an international destination and grow our tourism, arts and cultural industries.

IMPROVE LIVEABILITY

Being able to get around our city easily, quickly and safely whether by car, bike, public transport or walking are key measures for a liveable city. To create a more sustainable, well-connected city means providing access to alternative methods of transport, reducing our dependency of cars to alleviate traffic and reduce congestion and pollution. We need to explore opportunities to provide an efficient local network supported by frequent public transport options that link our communities and locations and encourage healthy alternatives such as walking and cycling.

We will need to work in close partnership with state and federal governments to make sure infrastructure and public transport options meet our community's needs. Activities and actions include:

- exploring transport options across the LGA and connect between suburbs, the stations and the river
- · improving public transport corridors
- · creating natural walking spaces
- extending LED lighting in public spaces for safety and to encourage walking
- reviewing toilet facilities and seating on walking tracks
- tackling urban sprawl.





ADVOCACY

The state and federal governments are investing in large infrastructure projects in the region that will have significant effect on the community's lifestyle. The state government also determines uses for crown lands and reserves. It is important for Council to be pro-active in advocating on behalf of our residents to these tiers of government in order to have more control over our planning for future generations. Over the term Council will work with governments to:

- develop a masterplan for Penrith Lakes
- develop joint regional priorities to inform the next iteration of the Western Sydney City Deal
- support and influence strategic planning in the Western Parkland City
- · support the implementation of the metro
- ensure assets and infrastructure are in place before finishing developments
- review and refine the advocacy strategy.

MARKETING, COMMUNICATIONS AND ENGAGEMENT

Understanding what services Council delivers and keeping people informed on Council activities that may affect them is important to our community. So too is the quality of customer service our residents experience when dealing with Council. The community is at the centre of all Council planning and must be actively engaged in local decision making and problem solving. Actions include:

- review and revise the Community Engagement Strategy
- develop marketing strategies to promote the area and Council's activities
- provide customer friendly digital systems and services
- maximise advertising, traditional and digital communications channels to promote the great work of Council and encourage community interaction
- · use technology to keep residents engaged.





REGATTA PARK

Council and the community's vision for a high-quality recreational destination at the Nepean River is being realised with a \$24 million upgrade to Regatta Park underway, further strengthening Penrith's position as Western Sydney's most liveable city.

Jointly funded with the Australian and NSW Governments through the City Deal's Western Parkland City Liveability Program, the upgrades will include 400 additional trees, two new playspaces including a water play, an accessible path leading down to the river foreshore, over-water viewing platforms, a junior cricket oval, amphitheatre, kiosk, functional car park and plenty of green open space.

Bringing greater access to the Nepean River and more opportunities to enjoy this special natural asset is central to Penrith's lifestyle and identity.

CITY PARK

The \$12 million project will provide a 7,000sqm park on the corner of Henry and Station Streets Penrith, a short walk from Penrith Train Station. The new green space will provide a welcoming, cool refuge that will invite workers, residents and visitors to explore the City Centre and enjoy great cafes, shops and businesses. City Park will include themed gardens, water features, natural shade, public artwork and a large central lawn – a place to meet, retreat, eat be active and connect.

Completion date: early 2023

Completion date: end of 2022









GIPPS STREET RECREATIONAL PRECINCT

A remarkable transformation of a former waste facility, Gipps Street Recreational Precinct will be like nothing else in Penrith. Everyone will find something there to keep them entertained, including multiple sports fields, full amenities, children's water play, a dedicated Youth Precinct and off-leash dog park. There will be outdoor gym equipment, shaded picnic areas and nature walks too.

When complete, Gipps Street Recreation Precinct will have the ability to cater for a wide range of sports and recreation users, as well as individuals and families looking to enjoy the outdoors.

Completion date: end of 2023

SOPER PLACE REVITALISATION

Soper Place Revitalisation is an exciting, property project that will form part of the Penrith City Centre revitalisation. When delivered, the site will have major benefits for Penrith residents, workers, visitors and businesses.

The development will transform part of the existing street level car park into a vibrant precinct with more car parking, commercial offices, multi-use community space, rooftop garden and green building façade to help combat urban heat.

The project is targeting a minimum 5 Star Green Star rating in line with Council's 'Cooling the City Strategy'. Public Art will also be included throughout the site to activate the new precinct. The multi-storey car park aims to offer parking spaces that meet a variety of needs, such as accessible parking, bicycle and motorbike parking, as well as parking with electric chargers.

The revitalisation of Soper Place will become a new destination in our City, providing improved opportunities for residents to work, commute and enjoy a new setting for leisure and play.

Completion date 2024







131 HENRY STREET

Council is transforming the former Council Chambers into a new commercial building known as 131 Henry Street. This project will be the catalyst for the revitalisation of the Penrith City Centre and will set a new benchmark for future city developments.

131 Henry Street will be a workplace of the future with an innovative climate-responsive design that benefits both the community and the future workers. It will feature ground floor retail, commercial space, on-site parking and green open spaces. The façade will activate both Station and Henry Street frontages.

The building will also incorporate best practice principles of environmentally sustainable design and is targeting a minimum 5 Star Green Star rating in line with Council's 'Cooling the City Strategy'.

Completion date: To Be Confirmed (subject to Business Case and Approvals)

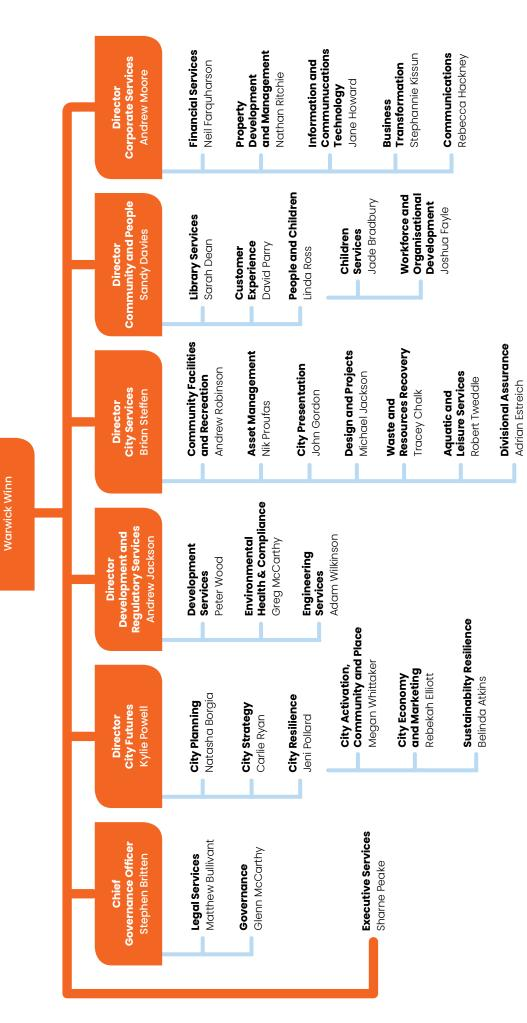
158-164 OLD BATHURST ROAD, EMU PLAINS

In 2021 Council acquired 16.29 hectares of industrial land at 158-164 Old Bathurst Road, Emu Plains – the former Rocla site. This strategic investment will enhance local employment opportunities and stimulate the local economy.

The proposed industrial precinct will create up to 350 new jobs in essential industries such as advanced manufacturing, logistics, warehouse distribution and construction. It will also inject \$36.4 million into our local economy each year. The site will also improve the supply of medium sized industrial land to attract business large and small to base their operation in Emu Plains and provide much-needed space for local business to start up or scale up.

Completion date:To Be Confirmed (subject to Business Case and Approvals)

Organisational Structure 2022



General Manager

Our Areas of Operation

Council operates out of four primary sites located across the Local Government Area (LGA). These locations are:

CIVIC CENTRE AND LIBRARY

601 High St, Penrith

WORKS DEPOT

34-58 Copeland St, Kingswood

ST MARYS OFFICE AND LIBRARY

207-209 Queen St, St Marys

ST CLAIR LIBRARY

Shop 12, St Clair Shopping Centre, Bennett Rd and Endeavour Avenue, St Clair

NORTH WARD NORTH ST MARY OXLEY PARK COLYTON ST CLAIR **EAST WARD** SOUTH ERSKINE PARK WARD KEMPS CREEK MOUNT

Our Services

- Provision of, management of, maintenance of, and construction of:
 - o civil assets
 - o recreational areas, public and open spaces
 - Council buildings and facilities
 - Council controlled cemeteries
 - o aquatic leisure centres and facilities
- Provision of, and management of waste and resource collection services
- Advocates to other levels of government
- · Planning for the future of the city
- Communication and engagement with customers and the community
- Provision of sustainability initiatives, programs and education
- · Management and development of property
- Supporting local emergency management services and contributing to public safety

- · Promotion and marketing of the city
- Provision of community activities and events
- Provision of a development assessment, certification and approval service
- Provision of compliance and regulatory functions, including animals and illegal dumping
- Protection and enhancement of the environment
- Provision of children services
- Provision of library service
- Provision of floodplain planning
- Provision of traffic management, parking and road safety planning for the city
- Provision of corporate functions to ensure the organisation runs efficiently and effectively and abides by all legislative requirements



Strategic Planning Framework

All local councils across the state are required to plan and report in line with the NSW Office of Local Government's Integrated Planning and Reporting Framework (IP&R).

The framework recognises that council plans and policies are directed by the community's desired outcomes and should not exist in isolation, that they are inter-connected and allow Council to draw its various plans together, understand how they interact and get the maximum leverage from their efforts by planning holistically and sustainably for the future.

The key elements of the framework are structured as follows:

- Penrith 2036+ Community Strategic Plan (CSP). This plan identifies the shared vision, aspirations and values of our community and its desired outcomes to inform long-term planning and the strategies to achieve them.
- The Delivery Program 2022 2026. This is Council's four-year commitment to achieving the outcomes and strategies of the CSP. It sets out the Principal Activities that Council will deliver and how our performance will be measured during its term of office. All plans, projects, activities, and funding allocations during the term are linked to this four-year program.
- Annual Operational Plans and Budgets. These specify the details of the Delivery Program – the individual projects and actions that will be undertaken and reported on during each financial year to achieve the Principal Activities.
- Resourcing Strategy. To support the Delivery
 Program effectively Council is required to develop
 a 10-year Resourcing Strategy. The strategy
 ensures Council has the necessary people, budget,
 technology and infrastructure in place to deliver
 against its commitments. Four medium to longterm components make up the strategy:
 - Workforce Management Strategy
 - o Long term financial plan
 - o Assets management plans
 - Digital Strategy.

Reporting in the Delivery Program

Penrith 2036+ Community Strategic Plan

- 15 year plan
- Review in 2025
- Community Outcomes
- Strategies
- Community Directions

All stakeholders responsible

Delivery Program 2022-2026

- Four-year plan
- Renewal in 2026
- Annual review
- Four-year
 Principal Activities
 aligned to CSP
- Key Performance
 Indicators for Council

Council program

Operational Plan and Budget

- One-year plan
- Renewed every year
- Actions to contribute to the implementation of the four-year Delivery Program Principal Activities

Council plan

State of our City Report

- Performance report on or Achievements of Principal Activities from the four-year Delivery Program
- Progress of Key Performance Indicators from the Delivery Program
- Change in community indicators from the Community Strategic Plan
- Presented to new incoming Council

Annual Report

- Performance report on or Achievements of Principal Activities from the four-year Delivery Program
- Progress of Key Performance Indicators from the four-year Delivery Program
- Performance report on our Achievements of actions from the annual
 Operational Plan

6 Monthly Report

- Update of progress on Principal Activities from the four-year Delivery Program
- Progress of the Key Performance Indicators from the four-year Delivery Program
- Update of progress on Actions from the annual Operational Plan

Prioritisation and Evaluation Process

HOW DELIVERY PROGRAM ACTIVITIES ARE PRIORITISED



Alignment with

if the activity is Conseduences not funded by council

Decision Activity

la Profile

Who will be impacted

How will they be

impacted

- Local Strategic What is the Activity
- Sustainable Development Planning Statement
 - Penrith Resilience Goals (SDG)
- Disability Inclusion Action Plan (PRAP)
- Action Plan (DIAP) Strategy Register
- Community
 - Councillor
- addresses a strategic need? is there that the request What existing evidence Executive

Executive Leadership

Councillor Strategy

Workshops

Engagement

Community

Participation Community

- resource does it require What internal external
- Can Someone else do it?

1b Investment Required

- What Investment is required
 - How long does it take to implement?

- Align with Community Does the Activity Outcomes.
- Community Outcomes: 1. We protect and
 - environment ecologically sustainable enhance an

How do we know the impact will happen.

Will all the impact be because of us.

For How Long

- 2. We are welcoming, healthy, happy, creative and connected
- 3. We plan and shape our growing City
- improve our built 4. We manage and environment
- and collaborative 5. We have open leadership

If the request is

not funded will

- Fund and include decides whether to: Leadership Team
- Program Not Fund

in Delivery

consequences for: there be negative

Other Council

Activities

Not Fund,

Public Confidence

Environment

Our Natural

Meeting our

Statutory

Obligations

but place on priority list. And informs council of priority decision.



Principal Activities

How to read this section

The next section of this document provides the details of all the Principal Activities Council will undertake in the four years from 1 July 2022 to 30 June 2026 - our Delivery Program. These Principal Activities link to the Community Strategic Plan 2036+ through the Strategies and Outcomes.

Council's Principal Activities Where the Community wants to be in 2036 How we will measure **Community Outcome** performance OUTCOME 1 PERFORMANCE MEASURE Strategy 1.1 Green the landscape, provide more shade and protect biodiversity We protect and Deliver programs that help improve our
 City's natural environment, including
 significant native roadside vegetation Number of programs developed Number of programs implemented enhance an ecologically sustainable environment Number of on-ground outcomes Number completed within set timefrom Where do we want to be? Strategy 1.2 Strengthen sustainability and climate resilience 1.2.1 Identify, support, develop and deliver initiatives to respond to a changing climate (including cooling the city and resilience initiatives) Number of initiatives developed. Number of initiatives implemented In 2036 our city has grown thoughtfully, maintaining the open space and rural charm that we value, for the enjoyment of our community and the protection of our notive plant and animal populations. We have taken steps to adopt to our charging clinate while continuing to embrace technological advancements to ensure our energy use and waste generation is smart and clean. 1.2.2 Help our residents and businesses understand how they can increase resource recovery, reduce waste and reduce carbon footprint Number of programs developed Number of programs implemented Program participation rates Number of downloads of the Waste and Resource Recovery Other guiding Council strategies and plans Waste Champion app The following Council strategies and plans provide additional guidance and activities in assisting Council to deliver on this Community Outcome: Manage the risk to and impact on life and property from the existing and potential future use of the floodplain Number of inductinas management plans completed
Percentage of properties on the floodplain covered by an adopted catchment-based Flood Risk Management Plan Cooling the City Strategy Biodiversity Asset Management Fra Resilient Penrith Action Plan (RPAP) 1.2.4 Provide advice on floodplain and stormwater management Provide accurate and timely advice within agreed service levels Strategy 1.3 Minimise the impacts of waste and pollution 1.3.1 Collaboratively manage illegal dumping - All matters are investigated in the across Western Sydney (RID Squad) - RIDonline Case Management Datal Regional Illegal Dumping (RID) RIDonline Case Management Database Adherence to EPA Service Level Agreem 1.3.2 Manage resource recovery and waste collection services CRM cases are responded to Waste and Resource within agreed service levels Number of CRM cases lodged (by population) 1.3.3 Guide landholders towards sustainable on-site management of sewage and wastewater to protect and enhance the quality of public health and the environment within the City Number of approval renewals issued prior to expiry New installation applications are issued within 15 working days

> Other related Council strategies and plans

26 PENRITH CITY COUNCI

Council's Business Unit responsible for delivery

OUTCOME 1

We protect and enhance an ecologically sustainable environment



Where do we want to be?

In 2036 our city has grown thoughtfully, maintaining the open space and rural charm that we value, for the enjoyment of our community and the protection of our native plant and animal populations. We have taken steps to adapt to our changing climate while continuing to embrace technological advancements to ensure our energy use and waste generation is smart and clean.

Other guiding Council strategies and plans

The following Council strategies and plans provide additional guidance and activities in assisting Council to deliver on this Community Outcome:

- Waste Avoidance and Resource Recovery Strategy
- Cooling the City Strategy
- Green Grid Strategy
- Biodiversity Asset Management Framework
- Resilient Penrith Action Plan (RPAP)
- Local Strategic Planning Statement (LSPS)

The following tables list the Principal Activities that Council is planning to deliver over the next four years.



Stro	itegy 1.1 Green the landscape, provid	de i	more shade and protect biodiversity			
1.1.1	Deliver programs that help improve our City's natural environment, including significant native roadside vegetation		Number of programs developed Number of programs implemented	Environmental Health		
1.1.2	Improve our natural areas, parks and public spaces	•	Number of on-ground outcomes Number completed within set timeframes	City Presentation -Nursery Operations and Bushcare		
Stro	itegy 1.2 Strengthen sustainability ar	nd (climate resilience			
1.2.1	Identify, support, develop and deliver initiatives to respond to a changing climate (including cooling the city and resilience initiatives)	•	Number of initiatives developed. Number of initiatives implemented Our total emissions produced (Tonnes CO2e)	Sustainability		
1.2.2	Help our residents and businesses understand how they can increase resource recovery, reduce waste and reduce carbon footprint	•	Number of programs developed Number of programs implemented Program participation rates Number of downloads of the Waste Champion app	Waste and Resource Recovery		
1.2.3	Manage the risk to and impact on life and property from the existing and potential future use of the floodplain	•	Number of flood studies completed Number of flood risk management plans completed Percentage of properties on the floodplain covered by an adopted catchment- based Flood Risk Management Plan	Floodplain and Stormwater Management		
1.2.4	Provide advice on floodplain and stormwater management	•	Provide accurate and timely advice within agreed service levels	Floodplain and Stormwater Management		
Stro	Strategy 1.3 Minimise the impacts of waste and pollution					
1.3.1	Collaboratively manage illegal dumping across Western Sydney (RID Squad)		All matters are investigated in the RIDonline Case Management Database Adherence to EPA Service Level Agreements	Regional Illegal Dumping (RID)		
1.3.2	Manage resource recovery and waste collection services	•	CRM cases are responded to within agreed service levels Number of CRM cases lodged (by population)	Waste and Resource Recovery		
1.3.3	Guide landholders towards sustainable on-site management of sewage and wastewater to protect and enhance the quality of public health and the environment within the City	•	Number of approval renewals issued prior to expiry New installation applications are assessed, and determinations issued within 15 working days	Environmental Health		



RESPONSIBILITY

OUTCOME 2

We are welcoming, healthy, happy, creative and connected



Where do we want to be?

In 2036 our community is resilient, where everyone is valued, feels safe and supported to participate in community life. We have access locally to the services and spaces we need for recreation and for mental, physical and spiritual wellbeing.

Other guiding Council strategies and plans

The following Council strategies and plans provide additional guidance and activities in assisting Council to deliver on this Community Outcome:

- Resilient Penrith Action Plan (RPAP)
- Disability Inclusion Action Plan (DIAP)
- · Cultural Action Plan
- Health Action Plan
- · Library Services Strategy
- Community Safety Plan

The following tables list the Principal Activities that Council is planning to deliver over the next four years.

PRII	NCIPAL ACTIVITY	P	ERFORMANCE MEASURE	RESPONSIBILITY	
Stra	Strategy 2.1 Build and support community resilience to adapt to changing circumstances				
2.1.1	Work with local communities to identify priority issues in their area and build local resilience	•	Our community satisfaction levels Number of Village Café programs planned Number of Village Café programs delivered Program participation rates	City Activation, Community and Place - Community Resilience	
2.1.2	Develop effective strategies that respond to the impacts of growth, redevelopment and change in our community	•	Number of programs developed Number of programs implemented	City Activation, Community and Place - Community Resilience	
2.1.3	Engage with our community on resource efficiency and to improve resilience	•	Number of programs delivered Program participation rates. Number of digital interactions	Resilience	



Strategy 2.2 Enhance community wellbeing, safety and neighbourhood amenity

2.2.1 Work in partnership to support the revitalisation of the Penrith, St Marys of Kingswood centres	 Number of partnership agreements in place Activities in line with set timelines (Completion %) 	City Activation, Community and Place – Place and Activation
2.2.2 Work with government and communi organisations to address local issues and improve the capacity and social wellbeing of the community	 Annual Community Sector Training and Development program developed Number of sessions delivered according to expected deliverables Participation rates Our community satisfaction levels. 	City Activation, Community and Place – Social Strategy
2.2.3 Work with partners to develop and integrate strategies that strengthen our community	 Number strategies developed Number of unique partners involved in developed strategies. Our community satisfaction levels 	City Activation, Community and Place – Social Strategy
2.2.4 Work with community and partners to foster a safe and welcoming City	Our community satisfaction levels	City Activation, Community and Place – Social Strategy
2.2.5 Help promote responsible pet owners	 Number of Companion Animal Act educational initiatives delivered Customer Interactions Investigations/inspections responded to within the agreed service levels as per Compliance and Enforcement Policy 	Animal Services
2.2.6 Provide advice and help protect and improve the health of our community	Scores on Doors ratings (Target >90%).	Environmental Health
2.2.7 Ensure buildings constructed are safe and healthy	 Number of complaints Number of complaints responded to within agreed service levels Number of audits completed 	Fire Safety Certification
2.2.8 Deliver Health, Fitness and Aquatic services to support social, health and wellbeing in the community	Member satisfaction levelsNumber of visitationsNumber of memberships	Aquatic and Leisure Services



and Torres Strait Islander community, their rich heritage and continuing culture

2.5.1 Develop strategic partnerships with Aboriginal communities and **Community Service Providers to** harness collective resources and respond to community needs

Number of partnerships developed

Number of partnerships implemented

City Activation, Community and Place - Social Strategy





OUTCOME 3

We plan and shape our growing City



Where do we want to be?

In 2036 Penrith is a popular and attractive place to live, work and visit with a thriving local economy. Good planning, investment, advocacy and partnerships, has improved liveability and opened up opportunities for our community to reside and work where we want to. Well designed and sustainable development complement its surroundings while maintaining and enhancing our unique local character and heritage.

Other guiding Council strategies and plans

The following Council strategies and plans provide additional guidance and activities in assisting Council to deliver on this Community Outcome:

- Local Strategic Planning Statement (LSPS)
- Local Environment Plans (LEP)
- Economic Development Strategy
- Local Housing Strategy
- Dunheved Business Park Revitalisation Strategy
- Employment Lands Strategy
- Night Time Economy Strategy
- Corridors and Centres Strategy
- Smart City Strategy
- Accessible Trails Hierarchy Strategy (PATHS))
- City Centre Parking Strategy
- · Community Participation Plan
- Rural Lands Strategy

The following tables list the Principal Activities that Council is planning to deliver over the next four years.



- 1. 0	ategy 3.1 Grow and support a thriving		
3.1.1	Enhance and grow Penrith's Economic Triangle	 Successful delivery of actions from the Strategy Implementation Plan Employment rates (Economic Triangle) Number of investment leads generated 	City Economy and Marketing
3.1.2	Facilitate and pursue investment leads based on industry sector research	Number of marketing campaigns deliveredNumber of digital interactionsEmployment rates	City Economy and Marketing
3.1.3	Promote Penrith as a place to live, visit and work in through city marketing and economic development initiatives	Number of visitorsEmployment rates	City Economy and Marketing
3.1.4	Facilitate opportunities to increase visitation to Penrith	Number of programs deliveredProgram participation rates	City Economy and Marketing – Tourism and International Partnerships
3.1.5	Create opportunities to enable cultural and economic international relationships for our existing and future community	 Number of partnerships and programs delivered 	City Economy and Marketing – Tourism and International
			Partnerships
		ng that will ensure balanced growth an Strategies progressing within set timelines	<u>. </u>
3.2.1	stegy 3.2 Undertake strategic planni Ensure our strategic framework and vision are contemporary and informs our		nd liveability
3.2.1	Ensure our strategic framework and vision are contemporary and informs our land use planning and advocacy Facilitate appropriate land use outcomes for our city that are consistent with our	 Strategies progressing within set timelines Planning proposals progressing 	nd liveability City Strategy
3.2.2	Ensure our strategic framework and vision are contemporary and informs our land use planning and advocacy Facilitate appropriate land use outcomes for our city that are consistent with our Local Strategic Planning Statement Influence state planning policies and legislation to ensure it responds to our land use vision and the needs of	 Strategies progressing within set timelines Planning proposals progressing within set timelines Number of submissions to the Department 	city Planning



PRINCIPAL ACTIVITY	PERFORMANCE MEASURE	RESPONSIBILITY			
3.2.6 Facilitate and plan for housing diversity and liveability	Number of plans considered for residential development	City Planning			
3.2.7 Guide sustainable quality development outcomes for the community through expert advice, transparent, efficient assessment, policy input and continuous improvement	 Number of Development Applications received by type Development Application processing time (Target 46 days) 	Development Applications			
3.2.8 Help minimise impacts on the environment from unauthorised activities	 Complaints responded to within service levels under Compliance and Enforcement Policy Compliance matters closed per month 	Development Compliance			
3.2.9 Ensure privately owned swimming pools are safe and healthy	 Complaints responded to within service levels under Compliance and Enforcement Policy Number of inspections carried out 	Development Compliance			
Strategy 3.3 Work with partners to develop plans that support the needs and interests of our community					
3.3.1 Support and influence tri-government strategic planning in the Western Parkland City by responding to the City Deal commitments	Activities in line with set timelines (Completion %)	City Strategy			
3.3.2 Work with government to develop strategic plans for priority precincts within the Greater Penrith to Eastern Creek Growth Area	Development of Stages 1 of Places of Penrith – progress %	City Strategy			
3.3.3 Support the work of the Federal and State Government in delivering Sydney Metro Western Sydney Airport in time for the opening of the Western Sydney Airport	 Activities in line with set timelines Project actions attributed to Council delivered 	City Strategy			
3.3.4 Certify future public assets being delivered as part of development	Activities within agreed service levelsNumber of certifications	Development Engineering			



OUTCOME 4

We manage and improve our built environment



Where do we want to be?

In 2036 we can move through our city with ease, knowing that our places and infrastructure are well planned, safe, maintained, and inclusive. We enjoy the abundant facilities available in each locality, designed and upgraded in consultation with our community.

Other guiding Council strategies and plans

The following Council strategies and plans provide additional guidance and activities in assisting Council to deliver on this Community Outcome:

- Strategic Asset Management Strategy
- Asset Management Plans
- Sport and Recreation Strategy

The following tables list the Principal Activities that Council is planning to deliver over the next four years.

PRII	NCIPAL ACTIVITY	Р	ERFORMANCE MEASURE	RESPONSIBILITY	
Strategy 4.1 Plan and manage sustainable transport infrastructure and networks to meet current and future community needs					
4.1.1	Work with relevant authorities to ensure adequate arterial road infrastructure and public transport services	•	Number of submissions made to Transport for NSW on state-based projects Number of requests made to Transport for NSW for improved services and infrastructure	Traffic Management, Parking and Road Safety	
4.1.2	Improve the amenity of Council owned public transport assets	•	Number of assets renewed (Target 4)	City Presentation – Civil Operations	
4.1.3	Help ensure efficient and fair use of parking spaces across the City	•	% of overstay parking offences processed Number of cars overstayed vs compliant Length of time cars overstayed parking time limit	Ranger Services	
4.1.4	Provide technical advice on parking issues and plan for the delivery of parking infrastructure	•	Provide accurate and timely advice within agreed service levels	Traffic Management, Parking and Road Safety	



Strategy 4.2 Plan for c				L
STRATEGIV /I ') PIAN TAR A	ana maintain a	ALLO DINIOSONAL	ana nian ai iai	ITV INTRACTRI ICTI IRA
311 41 5 4 7 2 1 1411 101 C	ana mantani a		ana man adai	ity ii iii asti actare

4.2.1 Provide technical advice and work collaboratively with stakeholders to development and implement road safety programs	 Number of road safety programs developed and implemented. Program participation rates. Activities in line with set timelines (Completion %) 	Traffic Management Parking and Road Safety
4.2.2 Improve the amenity of the City's roads, pathways and drainage network	 Roads and pathways statistics (kms o new roads, Pathways and Drainage). Response time to pothole complaints 	f City Presentation – Civil Operations
4.2.3 Design and deliver Council's major capital projects	Number of capital projectsNumber of capital projects deliveredActivities in line with set	Design and Projects
Strategy 4.3 Plan for, maintain and pro	timelines (Completion %). vide spaces and facilities that supp	port opportunities for
Strategy 4.3 Plan for, maintain and pro people to participate in recreational a 4.3.1 Manage and facilitate the use of community, sport, recreation and open space facilities	vide spaces and facilities that supp	Communities for Community Facilities and Recreation Operations
people to participate in recreational a 4.3.1 Manage and facilitate the use of community, sport, recreation and open	vide spaces and facilities that supportivities Number of bookings.	Community Facilities

Strategy 4.4 Ensure our public places are clean, safe, shaded, secure and accessible

4.4.1 Improve the amenity of the City's Public spaces		Number of complaints by type Response times within agreed service levels	City Presentation – Public Space and Building Maintenance
4.4.2 Help make our public spaces and community facilities safe and pleasant places to be	•	Complaints responded to within service levels under Compliance and Enforcement Policy	Ranger Services



OUTCOME 5

We have open and collaborative leadership



Where do we want to be?

In 2036 Council and community have a strong relationship built on trust and respect. Our city is governed responsibly and sustainably balancing current and future needs. Every voice is being heard and every decision is being driven by our empowered community.

Other guiding Council strategies and plans

The following Council strategies and plans provide additional guidance and activities in assisting Council to deliver on this Community Outcome:

- Community Strategic Plan (CSP)
- Long Term Financial Plan (LTFP)
- Community Engagement Strategy (CES)
- Resourcing Strategy
- Workforce Strategy
- Digital Strategy (includes the Smart City Strategy)
- Customer Experience Strategy

The following tables list the Principal Activities that Council is planning to deliver over the next four years.

PRINCIPAL ACTIVIT	Υ	P	ERFORMANCE MEASURE	RESPONSIBILITY
Strategy 5.1 Commu provided by Counc		ith	the community about the programs	and services
5.1.1 Ensure our comming informed about Committee and activities	•	•	Number of digital interactions Number of non-digital interactions	Communications
5.1.2 Provide a quality c through the conta counter in line with	•	•	Number of calls received Service level of answering calls within 2 minutes (Target 80%)	Customer Experience
Strategy 5.2 Encour	age community par	tic	ipation in collective decisions and ini	tiatives
5.2.1 Manage Council's engagement fram		•	Activities in line with set timelines (Completion %).	Corporate Strategy and Performance



Strategy 5.3 Deliver an efficient, transparent and accountable service to the community

			•
5.3.1 Provide property services and manage community and commercial requests for the use of Council owned or controlled land	•	Number of requests received by type Number of requests completed within in agreed service levels	Property Development and Management
5.3.2 Ensure Council's information technology is contemporary and meets the needs of the organisation and the community		Number of ICT enabled projects with a measure of benefits realised Number of service desk requests Number of service desk requests closed within agreed service levels	Information Technology
5.3.3 vSupport financial sustainability through financial planning and budget management and provide accurate reporting to the community		Measure and report on Financial Performance vs Budget Reporting completed in line with legislation Review Long Term Financial plan (LTFP) annually	Financial Services
5.3.4 Ensure our Integrated Planning and Reporting responsibilities are met	٠	Activities in line with set timelines (Completion %)	Corporate Strategy and Performance
5.3.5 Support and drive the organisation in identifying business improvement opportunities and service reviews		Number of service reviews completed Number of business improvement initiatives delivered	Business Improvement

Strategy 5.4 Plan for and manage City	res	ources for current and future gener	ations
5.4.1 Reduce Council's reliance on rateable income, by delivering property projects to achieve financial returns or significant value to Council and the community	•	Number of Property Projects. Return on investment (ROI) of projects	Property Development and Management
5.4.2 Realise the potential of land and property assets by focusing on operational and commercial sustainability of Council's Property Portfolio	٠	% of property at or above potential Return on investment (ROI)	Property Development and Management
5.4.3 Manage Council's assets to minimise risk, reflect lifecycle costs and meet community needs	٠	% of asset management plans that are current	Strategic Asset Management Planning
5.4.4 Enhance the engagement and performance of our employees so that our organisation can thrive and deliver high quality outcomes for the community	•	Staff turnover Absenteeism WHS Statistics Employee Engagement Survey (This will likely only occur once during the Delivery Program)	People and Culture





Corporate Enablers

The following functions of Council also provide enabling services to the organisation to ensure that all legislative requirements are met and the organisation is running efficiently. For budgeting purposes these costs are included in Outcome 5.

PRINCIPAL ACTIVITY	PERFORMANCE MEASURE
Business Systems	Maintain and support Council's corporate business information management systems
Council and Corporate Governance	Promote ethical behaviour through awareness and advice, and manage investigations of alleged corruption, maladministration or breaches of the Code of Conduct
	Participate in reviews and forums and make submissions that affect the community in respect to local government governance
	Manage Council's meeting calendar, meeting process and business papers to ensure open and fair decision making
Data and Visualisation	Manage our mapping, data and geographical information systems to meet the organisation and community needs
Divisional Assurance (City Services)	Undertake activities associated with the management of asbestos, other environmental management activities and risk and compliance reviews across the City Service Division
Executive Services	Provide support to the Mayor, Councillors and the Leadership Team
Fleet and Plant Management	Optimise the use of Council's fleet, plant and equipment to minimise risk and reflect lifecycle cost
Information Management	Ensure information management systems (people, processes and technology) comply with statutory requirements
Insurance and Risk	Administer and promote a consistent approach to risk through the Risk Management Strategy
Internal Audit	Undertake the audit program as agreed with the Audit Risk and Improvement Committee (ARIC) to ensure Council's operations are ethical and efficient
Legal Services	Provide legal advice and litigation services to Council
	Manage access to information requests
Project Management Office (PMO)	Support and drive the organisation in the effective management, governance and reporting of projects and initiatives



Four Year Financial Summary By Outcome

		2022-23			2023-24			2024-25			2025-26	
OUTCOME	OPERATING '000	CAPITAL '000	INCOME '000									
Outcome I We protect & enhance an ecologically sustainable environment	46,308	543	(40,364)	47,297	536	(41,224)	48,455	445	(42,102)	49,529	386	(42,922)
Outcome 2 We are welcoming, healthy, happy, creative and connected	68,199	2,202	(45,477)	68,438	1,601	(44,951)	70,053	1,628	(46,069)	71,567	1,656	(47,369)
Outcome 3 We plan and shape our growing City	18,295	856	(6,187)	18,420	782	(5,526)	18,762	806	(5,772)	19,182	543	(5,833)
Outcome 4 We manage and improve our built environment	55,169	102,737	(97,432)	57,868	111,421	(105,830)	60,496	92,513	(82,986)	63,079	52,123	(47,963)
Outcome 5 We have open and collaborative leadership	36,766	53,253	(194,867)	46,121	5,808	(160,760)	43,757	10,150	(165,135)	45,519	9,582	(169,079)
TOTAL	224,737	159,590	(384,327)	238,143	120,149	(358,291)	241,523	105,541	(347,064)	248,876	64,289	(313,165)



APPENDICES



Appendix 1 2022-23 Operational Plan

How to read this section

Community Outcome

The next section of this document, the 2022-23 Penrith City Council Operational Plan, provides the details of specific actions and projects that Council will undertake in the next 12 months (1 July 2022- 30 June 2023). These actions are listed under the relevant Principal Activity, Strategy and Community Outcome.

Council's Business Unit

Council will report on the action's progress in the six monthly Organisational Performance Report.

responsible for delivery OUTCOME 1: WE PROTECT AND ENHANCE AN ECOLOGICALLY SUSTAINABLE ENVIRONMENT CTION **RESPONSIBILITY** Strategy 1.1 Green the landscape, provide more shade and protect biodiversity SELIVER PROGRAMS THAT HELP IMPROVE OUR CITY'S NATURAL ENVIRONMENT, INCLUDING SIGNIFICANT NATIVE **ROADSIDE VEGETATION** 1.1.1a Deliver Water Management Projects for 2022-23 Environmental Health Assessment of Tree Vegetation Permit Applications 1.1.1b City Presentation - Nursery Operations and Bushcare 1.1.2a Complete programmed bush regeneration projects for 2022-23 City Presentation - Nursery Operations and Bushcare 1.1.2b Delivery of external funded grant projects for 2022-23 City Presentation - Nursery Operations and Bushcare 1.1.2c Manage the propagation and procurement off plants and trees for use in City Presentation - Nursery Council's parks and public spaces Operations and Bushcare Strategy 1.2 Strengthen sustainability and climate resilience 1.<mark>2.1 HELP OUR RESIDENTS AND BUSINESSES UNDERSTAND HOW TH</mark>EY CAN INCREASE RESOURCE RECOVERY, REDUCE WASTE AND REDUCE CARBON FOOTPRINT 1.2.1a Deliver, facilitate &/or support Cooling the City Initiatives Sustainability · Develop canopy cover targets Implement tree planting projects Deliver the Planning for Heat Advocacy Program Provide materials to increase awareness/capacity for residents to cool their homes

Action

Principal Activity

OUTCOME 1: WE PROTECT AND ENHANCE AN ECOLOGICALLY SUSTAINABLE ENVIRONMENT

ACTION RESPONSIBILITY

Strategy 1.1 Green the landscape, provide more shade and protect biodiversity

1.1.1	DELIVER PROGRAMS THAT HELP IMPROVE OUR CITY'S NATURAL ENVIRONMENT, INCL ROADSIDE VEGETATION	UDING SIGNIFICANT NATIVE			
	1.1.1a Deliver Water Management Projects for 2022-23	Environmental Health			
	1.1.1b Assessment of Tree Vegetation Permit Applications	City Presentation -Nursery Operations and Bushcare			
1.1.2	IMPROVE OUR NATURAL AREAS, PARKS AND PUBLIC SPACES				
	1.1.2a Complete programmed bush regeneration projects for 2022-23 City Presentation -Nurs Operations and Bushon				
	1.1.2b Delivery of external funded grant projects for 2022-23	City Presentation -Nursery Operations and Bushcare			
	1.1.2c Manage the propagation and procurement off plants and trees for use in Council's parks and public spaces	City Presentation -Nursery Operations and Bushcare			

Strategy 1.2 Strengthen sustainability and climate resilience

1.2.1	IDENTIFY, SUPPORT, DEVELOP AND DELIVER INITIATIVES TO RESPOND TO A CHANGING CLIMATE (INCLUDING
	COOLING THE CITY AND RESILIENCE INITIATIVES)

1.2.1a Deliver, facilitate &/or support Cooling the City Initiatives

Sustainability

- Develop canopy cover targets
 - Implement tree planting projects
 - Deliver the Planning for Heat Advocacy Program
 - Provide materials to increase awareness/capacity for residents to cool their homes

1.2.1b Implement, monitor and report on actions in the Resilient Penrith Action Plan (including emergency preparedness, renewable energy, community connection and partnership programs)

Sustainability

1.2.1c Commence implementation of the Circular Economy Roadmap

Sustainability

1.2.2 HELP OUR RESIDENTS AND BUSINESSES UNDERSTAND HOW THEY CAN INCREASE RESOURCE RECOVERY, REDUCE WASTE AND REDUCE CARBON FOOTPRINT

1.2.2a	Increase waste and recycling stream options available to residents to increase diversion rate from landfill	Waste and Resource Recovery
1.2.2b	Investigate options for residual household waste processing and disposal alternatives to landfill to improve resource recovery	Waste and Resource Recovery
1.2.2c	Review Council waste disposal practice and all communications to improve consistency within Council managed resource recovery streams	Waste and Resource Recovery
1.2.2d	Contribute and support Council teams to identify opportunity to meet corporate Sustainability goals	Waste and Resource Recovery

Linked to Local Strategic Planning Statement (LSPS) Linked to Resilient Penrith Action Plan (RPAP) Linked to Disability Inclusion Action Plan (DIAP)

OUTCOME 1: WE PROTECT AND ENHANCE AN ECOLOGICALLY SUSTAINABLE ENVIRONMENT

ACTION RESPONSIBILITY

1.2.3 MANAGE THE RISK TO AND IMPACT ON LIFE AND PROPERTY FROM THE EXISTING AND POTENTIAL FUTURE USE OF THE FLOODPLAIN

1.2.3a Progress the:

- Emu Plains Floodplain Risk Management Study and Plan
- Rickabys Creek Catchment Flood Study
- Oxley Park levee Investigation and Detailed Design


Floodplain and Stormwater Management

Strategy 1.3 Minimise the impacts of waste and pollution

1.3.2 MANAGE RESOURCE RECOVERY AND WASTE COLLECTION SERVICES

1.3.2a Offer sustainable resource recovery service options to the community and commercial sector

Waste and Resource Recovery





OUTCOME 2: WE ARE WELCOMING, HEALTHY, HAPPY, CREATIVE AND CONNECTED

ACTION RESPONSIBILITY

Strategy 2.1 Build and support community resilience to adapt to changing circumstances

011		W.D. (0.0 A) DECUMENTAL
2.1.1	WORK WITH LOCAL COMMUNITIES TO IDENTIFY PRIORITY ISSUES IN THEIR AREA AND BU	JILD LOCAL RESILIENCE
	2.1.1a Deliver the annual Village Café program and consider options to expand	City Activation, Community and Place - Community Resilience
	2.1.1b Deliver identified actions for 2022-23 in the Disability Inclusion Action Plan	City Activation, Community and Place - Community Resilience
2.1.2	DEVELOP EFFECTIVE STRATEGIES THAT RESPOND TO THE IMPACTS OF GROWTH, REDEVIOUR COMMUNITY	ELOPMENT AND CHANGE IN
	2.1.2a Develop and implement a Community Funding Policy	City Activation, Community and Place - Community Resilience
	2.1.2b Develop and implement a Community Services Tenancy Policy	City Activation, Community and Place - Community Resilience
	2.1.2c Develop and implement a Community and Cultural Facilities Strategy	City Activation, Community and Place - Community Resilience
2.1.3	ENGAGE WITH OUR COMMUNITY ON RESOURCE EFFICIENCY AND TO IMPROVE RESILIEN	CE.
	2.1.3a Develop and deliver community resilience programs, workshops and events	Resilience
	2.1.3b Inform and engage with the community on resilience through e-news and social media campaigns	Resilience
Stro	tegy 2.2 Enhance community wellbeing, safety and neighbourhood c	amenity
2.2.1	WORK IN PARTNERSHIP TO SUPPORT THE REVITALISATION OF THE PENRITH, ST MARYS A	AND KINGSWOOD CENTRES
	2.2.1a Develop a City Park Activation Plan	City Activation, Community and Place – Place and Activation
2.2.2	WORK WITH GOVERNMENT AND COMMUNITY ORGANISATIONS TO ADDRESS LOCAL ISS CAPACITY AND SOCIAL WELLBEING OF THE COMMUNITY	SUES AND IMPROVE THE
	2.2.2a Develop and deliver an annual Community Sector Training and Development program developed	City Activation, Community and Place – Social Strategy



OUTCOME 2: WE ARE WELCOMING, HEALTHY, HAPPY, CREATIVE AND CONNECTED **ACTION RESPONSIBILITY** 2.2.3 WORK WITH PARTNERS TO DEVELOP AND INTEGRATE STRATEGIES THAT STRENGTHEN OUR COMMUNITY 🛑 2.2.3a Develop and deliver endorsed actions identified in Community Action Planning City Activation, Community and Place - Social Strategy 2.2.3b Work in partnership to deliver actions identified in the Resilient Penrith City Activation, Community Action Plan and Place - Place and Activation 2.2.4 WORK WITH COMMUNITY AND PARTNERS TO FOSTER A SAFE AND WELCOMING CITY 2.2.4a Develop a Community Safety Plan (2022-26) City Activation, Community and Place - Social Strategy 2.2.4b Provide security for Council property and public areas Security and Emergency Management 2.2.4c Provide support to emergency services to prepare for and respond to Security and Emergency emergencies Management 2.2.5 HELP PROMOTE RESPONSIBLE PET OWNERSHIP 2.2.5a Deliver 12 educational programs around responsible pet ownership **Animal Services** 2.2.6 PROVIDE ADVICE AND HELP PROTECT AND IMPROVE THE HEALTH OF OUR COMMUNITY 2.2.6a Deliver the water health monitoring and sampling program for 2022-23 Environmental Health 2.2.6b Deliver the annual program of Food Safety investigations for 2022-23 **Environmental Health** 2.2.6c Deliver the Skin Penetration Safety Program for 2022-23 **Environmental Health**

2.2.8 DELIVER HEALTH, FITNESS AND AQUATIC SERVICES TO SUPPORT SOCIAL, HEALTH AND WELLBEING IN THE COMMUNITY

2.2.8a Source funding to develop a needs analysis, masterplan, business case and delivery of an aquatic and leisure facility in the LGA that provides a range of services including hydrotherapy

2.2.6d Deliver the Public Swimming Pool & Splashpark Safety Program for 2022-23

2.2.6e Deliver the Regulated System Program (Legionella Safety) for 2022-23

2.2.6f Participate in the NSW Health Arbovirus Surveillance Program for 2022-23

Aquatic and Leisure Services

Environmental Health

Environmental Health

Environmental Health



OUTCOME 2: WE ARE WELCOMING, HEALTHY, HAPPY, CREATIVE AND CONNECTED

ACTION RESPONSIBILITY

Strategy 2.3 Plan for, deliver and improve community services

2.3.1 DELIVER LIBRARY SERVICES THAT SUPPORT A VIBRANT, CONNECTED COMMUNITY	
2.3.1a Develop and implement inclusive and accessible practices and spaces into all our branches and services	Library Services
2.3.1b Commence implementation of the Library Strategy (2022-27)	Library Services
2.3.2 DELIVER HIGH QUALITY CHILDREN'S SERVICES	
2.3.2a Deliver playground upgrades as per the Budget Development Report 2022-23	Children's Services
2.3.2b Deliver building upgrades as per the Budget Development Report 2022-23	Children's Services
2.3.3 PROVISION OF CEMETERIES TO ASSIST IN MEETING COMMUNITY NEEDS	
2.3.3a Review, update and implement the Cemeteries Policy	Cemeteries

Strategy 2.4 Support and provide opportunities to participate in activities and events that celebrate our diversity, culture an creativity

.4.1 CONDUCT AND SUPPORT EVENTS THAT INCLUDE ALL MEMBERS OF OUR COMMUNITY	
2.4.1a Develop a Night Time Economy Strategy	City Activation, Community and Place – Place and Activation
2.4.1b Deliver the annual REAL Festival in accordance with the REAL Festival Strategy and 10 Year Action Plan	City Activation, Community and Place – Place and Activation
2.4.1c Deliver an annual calendar of civic and ceremonial events	Communications
.4.2 SUPPORT AND IMPLEMENT INITIATIVES WHICH CONTRIBUTE TO CULTURE AND CREATIV	ITY ACROSS OUR CITY
2.4.2a Develop a Cultural Strategy and Action Plan	City Activation, Community and Place – Place and Activation

Strategy 2.5 Respect, engage and celebrate our diverse Aboriginal and Torres Strait Islander community, their rich heritage and continuing culture

2.5.	1 DEVELOP STRATEGIC PARTNERSHIPS WITH ABORIGINAL COMMUNITIES AND COMMUNI HARNESS COLLECTIVE RESOURCES AND RESPOND TO COMMUNITY NEEDS	TY SERVICE PROVIDERS TO
	2.5.1a Develop a Reflect Reconciliation Action Plan (2023 - 2024)	City Activation, Community

City Activation, Community and Place - Social Strategy



OUTCOME 3: WE PLAN AND SHAPE OUR GROWING CITY	
ACTION	RESPONSIBILITY
trategy 3.1 Grow and support a thriving local economy	
.1.1 ENHANCE AND GROW PENRITH'S ECONOMIC TRIANGLE	
3.1.1a Deliver identified 2022-23 actions the Economic Development Strategy 20 2026	22- City Economy and Marketing
1.2 FACILITATE AND PURSUE INVESTMENT LEADS BASED ON INDUSTRY SECTOR RESEA	ARCH
3.1.2a Deliver an updated City Investment Prospectus and associated suite of to	ools City Economy and Marketing
3.1.2b Participation in the CSIRO Gen STEM Partnership for 2022	City Economy and Marketing
1.3 PROMOTE PENRITH AS A PLACE TO LIVE, VISIT AND WORK IN THROUGH CITY MARI DEVELOPMENT INITIATIVES	KETING AND ECONOMIC
3.1.3a Implement the Brand Marketing Strategy 2022-2032	City Economy and Marketing
3.1.3b Deliver the "THRIVE PENRITH" strategic framework	City Economy and Marketing
1.4 FACILITATE OPPORTUNITIES TO INCREASE VISITATION TO PENRITH	
3.1.4a Deliver identified 2022-23 actions of the Visitor Economy Strategy 2022-2	O32 City Economy and Marketing
3.1.4b Produce and distribute an updated Visitor Guide	City Economy and Marketing
1.5 CREATE OPPORTUNITIES TO ENABLE CULTURAL AND ECONOMIC INTERNATIONAL I AND FUTURE COMMUNITY	RELATIONSHIPS FOR OUR EXISTIN
3.1.5a Deliver identified 2022-23 actions of Council's International Partnerships Program	City Economy and Marketing – Tourism an International Partnershi _l
trategy 3.2 Undertake strategic planning that will ensure balanced	growth and liveability
2.1 ENSURE OUR STRATEGIC FRAMEWORK AND VISION ARE CONTEMPORARY AND INI	FORMS OUR LAND USE PLANNING
3.2.1a Review and refine the Advocacy Strategy	City Strategy

3.2.1 ENSURE OUR STRATEGIC FRAMEWORK AND VISION ARE CONTEMPORARY AND INFOR AND ADVOCACY	MS OUR LAND USE PLANNING
3.2.1a Review and refine the Advocacy Strategy	City Strategy
3.2.1b Development of a Masterplan and Structure Plan for St Marys	City Strategy
3.2.1c Development of a Structure Plan for Penrith City Centre	City Strategy
3.2.1d Development of a Structure Plan for the Quarter	City Strategy
3.2.1e Development of a Structure Plan for Werrington and Kingswood	City Strategy



OUTCOME 3: WE PLAN AND SHAPE OUR GROWING CITY	
ACTION	RESPONSIBILITY
3.2.2 FACILITATE APPROPRIATE LAND USE OUTCOMES FOR OUR CITY THAT ARE CONSIST PLANNING STATEMENT	TENT WITH OUR LOCAL STRATEGIC
3.2.2a Assess and progress planning proposals	City Planning
3.2.3 INFLUENCE STATE PLANNING POLICIES AND LEGISLATION TO ENSURE IT RESPONDS NEEDS OF OUR COMMUNITY	TO OUR LAND USE VISION AND THE
3.2.3a Contribute to the Masterplan for the Penrith Lakes SEPP	City Planning
3.2.3b Contribute to the Development Control Plan (DCP) and precinct plans for Aerotropolis	the City Planning
3.2.4 ENSURE SERVICES, FACILITATES AND INFRASTRUCTURE MEET THE NEEDS OF A GROCONTRIBUTIONS FRAMEWORK	WING POPULATION THROUGH THE
3.2.4a Develop contribution plans for provision of local infrastructure	City Planning
3.2.4b Develop and finalise Voluntary Planning Agreements (VPA) to deliver local infrastructure	City Planning
3.2.5 PROVIDE ADVICE AND MAINTAIN A CONTEMPORARY PLANNING FRAMEWORK OF L	AND USE AND STATUTORY PLANS
3.2.5a Finalise the St Marys Precinct Plan Amendment 3	City Planning
3.2.5b Review Penrith LEP 2010	City Planning
3.2.5c Review Penrith DCP2014	City Planning
3.2.6 FACILITATE AND PLAN FOR HOUSING DIVERSITY AND LIVEABILITY	
3.2.6a Assist with the implementation of the Western Sydney Planning Partnershi (WSPP) District Affordable Housing Strategy	p City Planning
3.2.8 HELP MINIMISE IMPACTS ON THE ENVIRONMENT FROM UNAUTHORISED ACTIVITIES	
3.2.8a Carry out building site and development inspections	Development Compliance
3.2.9 ENSURE PRIVATELY OWNED SWIMMING POOLS ARE SAFE AND HEALTHY	
3.2.9a Deliver a program of education and communication around private swimming pools	Development Compliance



OUTCOME 3: WE PLAN AND SHAPE OUR GROWING CITY

ACTION RESPONSIBILITY

Strategy 3.3 Work with partners to develop plans that support the needs and interests of our community

0 0	odi community	
3.3.1	3.3.1 SUPPORT AND INFLUENCE TRI-GOVERNMENT STRATEGIC PLANNING IN THE WESTERN PARKLAND CITY BY RESPONDING TO THE CITY DEAL COMMITMENTS	
	3.3.1a Develop joint regional priorities to inform the next iteration of the Western Sydney City Deal City Stro	ntegy
	3.3.lb Contribute to the development of the Blueprint and Regional Economic City Stro Development Strategy for the Western Parkland City	ntegy
3.3.2	2 WORK WITH GOVERNMENT TO DEVELOP STRATEGIC PLANS FOR PRIORITY PRECINCTS WITHIN THE GREAT TO EASTERN CREEK GROWTH AREA	TER PENRITH
	3.3.2a Finalise the draft Places of Penrith Strategy stage 1 (Employment Lands, City Strategies)	ntegy
3.3.3	3 SUPPORT THE WORK OF THE FEDERAL AND STATE GOVERNMENT IN DELIVERING SYDNEY METRO WESTERI AIRPORT IN TIME FOR THE OPENING OF THE WESTERN SYDNEY AIRPORT	N SYDNEY
	3.3.3a Facilitate implementation of Interface Agreement with Sydney Metro City Stro	ntegy



OUTCOME 4 - WE MANAGE AND IMPROVE OUR BUILT ENVIRONMENT

ACTION RESPONSIBILITY

Strategy 4.1 Plan and manage sustainable transport infrastructure and networks to meet current and future community needs

4.1.1		K WITH RELEVANT AUTHORITIES TO ENSURE ADEQUATE ARTERIAL ROAD INFRAST SPORT SERVICES	RUCTURE AND PUBLIC
	4.1.1a	Advocate for improved public transport across the Local Government Area (LGA)	Traffic Management, Parking and Road Safety
4.1.2	IMPR	OVE THE AMENITY OF COUNCIL OWNED PUBLIC TRANSPORT ASSETS	
	4.1.2a	Implement the rolling Bus Shelter Renewal Program by installing 4 bus shelters	City Presentation – Civil Operations
4.1.3	HELP	ENSURE EFFICIENT AND FAIR USE OF PARKING SPACES ACROSS THE CITY	
	4.1.3a	Delivery of the installation of parking sensors in accessible parking spots in the Local Government Area	Rangers

Strategy 4.2 Plan for and maintain accessible, safe and high quality infrastructure		
4.2.1 PROVIDE TECHNICAL ADVICE AND WORK COLLABORATIVELY WITH STAKEHOLDERS TO DEVELOPMENT AND IMPLEMENT ROAD SAFETY PROGRAMS		
4.2.1a Secure appropriate grant funding to address road safety and accident black spots across our local road network	Traffic Management, Parking and Road Safety	
4.2.2 IMPROVE THE AMENITY OF THE CITY'S ROADS, PATHWAYS AND DRAINAGE NETWORK		
4.2.2a Deliver annual program of maintenance on the City's roads and pathways for 2022-23	City Presentation – Civil Operations	
4.2.2b Implement the rolling Road Asset Renewal Program for 2022-23	City Presentation – Civil Operations	
4.2.2c Implement the rolling Footpath and Shared Pathway Program for 2022-23	City Presentation – Civil Operations	
4.2.2d Deliver annual program of maintenance on Council's drainage infrastructure for 2022-23	City Presentation – Civil Operations	
1.2.3 DESIGN AND DELIVER COUNCIL'S MAJOR CAPITAL PROJECTS		
4.2.3a Progress the construction of the Soper Place Multi-storey Carpark project	Design and Projects	
4.2.3b Progress the construction of the Gipps Street Recreation Precinct project	Design and Projects	
4.2.3c Completion of construction of the Regatta Park precinct project	Design and Projects	
4.2.3d Progress the construction of the Dunheved Road Upgrade project	Design and Projects	

OUTCOME 4 - WE MANAGE AND IMPROVE OUR BUILT ENVIRONMENT

ACTION RESPONSIBILITY

Strategy 4.3 Plan for, maintain and provide spaces and facilities that support opportunities for peple to participate in recreational activities

4.3.2 PLAN FOR COMMUNITY FACILITY, SPORT, RECREATION, PLAY, OPEN SPACE INFRASTRUCTURE PROVISION AND SUPPORT PROJECT DELIVERY	
4.3.2a Implement programmed 2022-23 actions from the Sport and Recreation Strategy	Community Facilities and Recreation Planning
4.3.3 IMPROVE THE AMENITY OF THE CITY'S SPORTSGROUNDS, PARKS AND OPEN SPACES	
4.3.3a Deliver annual program of maintenance on Council's sportsgrounds for 2022-23	City Presentation – Parks, Sportsgrounds and Open Space Maintenance
4.3.3b Contribute to the delivery of Parks Asset Renewal Program	City Presentation – Parks, Sportsgrounds and Open Space Maintenance
4.3.3c Deliver annual program of maintenance on Council's playgrounds and water play areas for 2022-23	City Presentation – Parks, Sportsgrounds and Open Space Maintenance

Strategy 4.4 Ensure our public places are clean, safe, shaded, secure and accessible

I IMPROVE THE AMENITY OF THE C	CITY'S PUBLIC SPACES	
4.4.1a Deliver annual program (of maintenance on Council's car parks for 2022-23	City Presentation – Public Space and Building Maintenance
4.4.1b Deliver annual program of 2022-23	of maintenance on Council's public spaces for	City Presentation – Public Space and Building Maintenance
4.4.1c Deliver annual program of	of maintenance on public trees for 2022-23	City Presentation – Publi Space and Building Maintenance
4.4.1d Deliver annual program of 2022-23	of maintenance on Council's public buildings for	City Presentation – Public Space and Building Maintenance
2 HELP MAKE OUR PUBLIC SPACES	AND COMMUNITY FACILITIES SAFE AND PLEASANT PL	ACES TO BE
4.4.2a Conduct regular illegal si compliance campaigns	ignage and abandoned shopping trolley	Rangers

OUTCOME 5 - WE HAVE OPEN AND COLLABORATIVE LEADERSHIP

5.3.5a Develop a program of Service Reviews

ACTION RESPONSIBILITY

Strategy 5.1 Communicate effectively with the community about the programs an services

• • • •	ENSU	RE OUR COMMUNITY IS ACTIVELY INFORMED ABOUT COUNCIL'S NEWS AND ACTIV	ITIES
	5.1.1a	Produce 4 quarterly "Our Place" community news brochures	Communications
	5.1.1b	Undertake communication campaigns for Council's major projects and programs	Communications
	5.1.1c	Investigate opportunities for new ways to communicate with the community	Communications
Strc	ıtegy	5.2 Encourage community participation in collective decisions a	nd initiatives
5.2.1	MAN	AGE COUNCIL'S COMMUNITY ENGAGEMENT FRAMEWORK	
	5.2.1a	Review and adoption of Community Engagement Strategy by December 2022	Corporate Strategy and Performance
	ENSU	5.3 Deliver an efficient, transparent and accountable service to t RE COUNCIL'S INFORMATION TECHNOLOGY IS CONTEMPORARY AND MEETS THE N THE COMMUNITY	<u> </u>
	5.3.20	Implement Customer Experience Transformation technology project – Community Facilities and Recreation online booking, payments, facilities management and access	Information Technolog
	5.3.2b	Implement Customer Experience Transformation technology project – Customer Feedback, Satisfaction and Complaints	Information Technolog
		the state of the s	Information Technolog Business Systems
5.3.3	5.3.2c	Customer Feedback, Satisfaction and Complaints Finalise the business case and commence procurement processes for the	Business Systems
5.3.3	5.3.2c	Customer Feedback, Satisfaction and Complaints Finalise the business case and commence procurement processes for the Enterprise Resource Planning (ERP) project ORT FINANCIAL SUSTAINABILITY THROUGH FINANCIAL PLANNING AND BUDGET MA	Business Systems
5.3.3	5.3.2c 5 SUPP ACCU 5.3.3c	Customer Feedback, Satisfaction and Complaints Finalise the business case and commence procurement processes for the Enterprise Resource Planning (ERP) project ORT FINANCIAL SUSTAINABILITY THROUGH FINANCIAL PLANNING AND BUDGET MADRATE REPORTING TO THE COMMUNITY I Provide accurate information to Council and the community on Council's	Business Systems
	5.3.2c SUPP ACCU 5.3.3c	Customer Feedback, Satisfaction and Complaints Finalise the business case and commence procurement processes for the Enterprise Resource Planning (ERP) project ORT FINANCIAL SUSTAINABILITY THROUGH FINANCIAL PLANNING AND BUDGET MADIRATE REPORTING TO THE COMMUNITY Provide accurate information to Council and the community on Council's financial position and activities Ensure compliance with all regulatory financial requirements are met	Business Systems NAGEMENT AND PROVIDE Financial Services



Business Improvement

OUTCOME 5 - WE HAVE OPEN AND COLLABORATIVE LEADERSHIP

ACTION RESPONSIBILITY

Strategy 5.4 Plan for and manage City resources for current and future generations

Strategy 5.4 Plan for and manage City resources for current and future c	jenerations
4.1 REDUCE COUNCIL'S RELIANCE ON RATEABLE INCOME, BY DELIVERING PROPERTY PROJE RETURNS OR SIGNIFICANT VALUE TO COUNCIL AND THE COMMUNITY	CTS TO ACHIEVE FINANCIA
5.4.1a Progress the Erskine Park Urban Reinvestment Project	Property Development and Management
5.4.lb Progress the 131 Henry Street Project	Property Development and Management
5.4.1c Progress the 158-164 Old Bathurst Road, Emu Plains Project	Property Development and Management
5.4.1d Development of property investment options and/or solutions	Property Development and Management
4.2 REALISE THE POTENTIAL OF LAND AND PROPERTY ASSETS BY FOCUSING ON OPERATION SUSTAINABILITY OF COUNCIL'S PROPERTY PORTFOLIO	AL AND COMMERCIAL
5.4.2a Progress the Kingswood and St Marys commuter car park projects	Property Developmen and Management
4.3 MANAGE COUNCIL'S ASSETS TO MINIMISE RISK, REFLECT LIFECYCLE COSTS AND MEET C	COMMUNITY NEEDS
5.4.3a Improve systems and processes around asset management	Strategic Asset Management Planning
4.4 ENHANCE THE ENGAGEMENT AND PERFORMANCE OF OUR EMPLOYEES SO THAT OUR OF AND DELIVER HIGH QUALITY OUTCOMES FOR THE COMMUNITY	RGANISATION CAN THRIVE
5.4.4a Commence implementation of our Capability Framework	People and Culture
5.4.4b Grow Leadership Development	People and Culture
5.4.4c Develop a Safety Strategy	People and Culture
5.4.4d Strengthen child-safe practices as part of our commitment to being a child safe organisation	People and Culture



2022-23 BUDGET BY OUTCOME					
ОИТСОМЕ	OPERATING BUDGET '000	CAPITAL BUDGET '000	INCOME BUDGET '000	NET BUDGET '000	
Outcome 1 We protect & enhance an ecologically sustainable environment	46,125.4	542.7	(40,363.6)	6,304.5	
Outcome 2 We are welcoming, healthy, happy, creative and connected	68,201.7	2,201.8	(45,476.7)	24,926.7	
Outcome 3 We plan and shape our growing City	18,295.4	856.2	(6,186.6)	12,965.0	
Outcome 4 We manage and improve our built environment	55,349.1	102,736.5	(97,432.4)	60,653.2	
Outcome 5 We have open and collaborative leadership	36,765.5	53,252.5	(194,867.3)	(104,849.3)	
Corporate Enablers*	11,356.3	4,384.2	(5,514.6)	10,225.9	
	224,737.0	159,589.6	(384,326.6)	(0.0)	

^{*}Corporate Enablers is the 2022-23 budget of services that enable Council to meet all its legislative requirements and ensure the organisation is running efficiently. These currently sit within Outcome 5.



2022-23 BUDGET BY FUNCTION CAPITAL BUDGET **OPERATING INCOME** NET BUDGET **BUDGET '000** 1000 **'000 FUNCTION** 1000 1,178.6 (280.0)898.6 **Animal Services** Aquatic and Leisure Services 8,739.9 (5,466.1)3,273.8 699.5 **Business Improvement** 699.5 481.7 **Business Systems** 969.6 _ (487.9)Cemeteries 813.0 (813.0)Children's Services 31,167.1 775.0 (29,486.6)2,455.5 (40.0)City Economy and Marketing 1,210.3 1,170.3 City Planning 3,343.5 856.2 (2,149.6)2,050.2 (332.9)City Strategy 2,188.4 1,855.5 13,671.6 28,644.1 (24,522.8)17,792.9 Civil Maintenance, Renewal and Construction Communications 2,458.4 (109.6)2,348.8 Community Facilities and Recreation 1,714.0 99.0 (768.0)1,045.0 Operations Community Facilities and Recreation Planning 1,823.0 1,010.7 (1,627.2)1,206.4 582.1 8.0 (8.0)582.1 Community Resilience (Community Safety) Community Resilience (Neighbourhood 1,940.6 720.8 (2,235.4)426.0 Renewal) Corporate Strategy and Performance 1,028.1 3.4 1,031.5 127.7 Council and Corporate Governance 1,351.3 1,479.0 3,288.5 (187.5)3,101.0 Customer Experience Data and Visualisation 900.2 (105.8)794.5 3,699.9 65,353.2 (62,552.1)6,501.1 Design and Projects 6,341.9 (2,871.8)3,470.0 **Development Applications** Development Compliance 2,287.1 (427.8)1,859.3 1,684.5 (315.5)1,369.0 Development Engineering (90.0)548.3 Divisional Assurance (City Services) 638.3 Environment Health (Biodiversity) 2,287.7 385.7 (1,235.7)1,437.7 Environmental Health (Public Health) 1,627.7 (381.4)1,246.3 **Executive Services** 4,718.2 _ 340.2 5,058.4 **Financial Services** 3,214.3 (137,379.5) (134,165.3)Fire Safety and Certification 1,917.3 (643.0)1,274.3 Fleet and Plant Management 541.8 4,384.2 (4,753.8)172.2 Floodplain and Stormwater Management 1,353.7 120.0 (936.1)537.6 (47.7)(47.7)Information Management Information Technology 476.8 615.1 1,206.8 2,298.7 Insurance and Risk Management 575.8 (1,285.4)(709.6)425.8 (52.0)373.9 Internal Audit 650.1 840.0 1,490.1 Legal Services 6,760.5 644.4 (861.4)6,543.6 Libraries

2022-23 BUDGET BY FUNCTION NET BUDGET CAPITAL BUDGET **OPERATING INCOME** BUDGET **BUDGET** 1000 1000 1000 1000 **FUNCTION** Nursery Operations and Bushcare 1,190.6 (163.0)1,027.6 Penrith Performing & Visual Arts 4,678.4 (2,376.0)2,302.3 Penrith Whitewater Stadium 1,196.0 (626.0)570.0 People and Culture 4,797.2 (766.6)4,030.5 Place and Activation 2,513.7 (713.3)1,800.4 585.1 585.1 Project Management Office (PMO) Property Development and Management 4,209.0 48,253.2 (51,687.0)775.2 7,274.5 Public Space Maintenance (Buildings) 3,190.4 (4,464.1)6,000.8 Public Space Maintenance (City Services) 17,362.4 (192.3)17,170.2 (1,817.4) 9,746.5 7,929.1 Public Space Maintenance (Cross City) Purchasing and Supply 1,180.4 (178.0)1,002.5 2,254.2 (1,428.4)825.8 Ranger Services Regional Illegal Dumping 1,575.3 37.0 (1,399.4)212.8 366.2 366.2 Resilience Security and Emergency Services Management 2,856.2 20.0 (658.1)2,218.1

1,864.4

4,057.1

528.2

1,239.7

1,887.1

39,189.8

224,737.0

TOTAL

Social Strategy (CCD)

Sustainability

Strategic Asset Management Planning

Tourism and International Partnerships

Traffic Management, Parking and Road Safety

Waste Avoidance and Resource Recovery

33.5

354.8

159,589.6

(928.5)

(254.7)

(9.6)

(49.0)

(60.0)

(36,619.7)

(384,326.6)

969.4

3,802.3

518.6

1,190.7

2,181.9

2,570.1

(0.0)

Appendix 2 Budget and Revenue Policies and Statements

DELIVERY PROGRAM FINANCIAL ESTIMATES – 2022-26				
	2022-23 ORIGINAL BUDGET \$000	2023-24 ORIGINAL BUDGET \$000	2024-25 ORIGINAL BUDGET \$000	2025-26 ORIGINAL BUDGET \$000
Operating Expenditure				
Employee Costs	(135,975.0)	(139,858.8)	(143,288.7)	(147,486.3)
Interest Charges	(1,233.3)	(2,883.4)	(4,261.5)	(5,984.1)
Depreciation and Amortisation	(47,328.0)	(48,656.1)	(51,214.4)	(52,924.8)
Materials and Contracts	(78,739.4)	(81,347.6)	(84,938.8)	(86,280.9)
Other Expenses	(13,095.2)	(13,354.1)	(13,627.1)	(13,866.4)
Net (Loss)/Gain from the Disposal of Assets	(554.2)	5,081.6	(587.5)	(601.8)
Total Operating Expenditure	(276,925.0)	(281,018.5)	(297,918.0)	(307,144.2)
Operating Revenue				
Rates and Annual Charges	188,561.7	194,438.1	200,350.9	206,406.9
User Charges and Fees	45,485.2	47,586.5	48,982.7	50,705.5
Interest Income	3,175.1	3,433.5	3,665.6	4,006.4
Operating Grants and Contributions	9,130.3	16,794.6	16,618.6	16,374.4
Other Revenue	6,415.3	7,288.5	8,705.1	9,575.2
Total Operating Revenue	252,767.7	269,541.2	278,322.9	287,068.4
Result before Capital Grants and Contributions	(24,157.4)	(11,477.3)	(19,595.0)	(20,075.8)
Capital Grants & Contributions	42,805.5	42,833.3	33,861.1	32,098.5
Operating Result	18,648.1	31,356.1	14,266.0	12,022.7
Funding Statement (Sources & Applicat	ion)			
Add back non funded items	52,197.2	48,025.9	56,395.2	58,268.7
Funds received from Sale of Assets	5,547.5	8,218.2	2,504.2	1,718.2
Loans Received	37,800.0	30,000.0	37,228.1	-
Budget (Surplus) / Deficit	-			
Funds Transferred (to)/from Reserves held	45,315.5	2,456.8	(4,946.3)	(7,797.1)
Net Fund Available	159,508.4	120,057.0	105,447.1	64,212.5
Application of Funds				
Assets Acquired	(153,063.8)	(139,155.2)	(123,781.0)	(82,206.4)
Internal Loans	81.2	91.5	93.6	76.8
Loan Repayments Made	(6,525.8)	(5,994.7)	(6,255.9)	(6,378.9)
Total Application	(159,508.4)	(145,058.4)	(129,943.2)	(88,508.5)
Net Costs funded from Rates & Other Untied Income		(25,001.5)	(24,496.1)	(24,296.0)

Financial summary

FRAMEWORK

This section provides a background to Council's financial capacity and sets out Council's financial intentions for 2022-23. The plans are not fixed, and Council can amend its budget at any time during the year. The budget sets out capital and other works and how they will be funded and incorporates the directions of the Community Plan and Delivery Program.

FINANCIAL CONTEXT AND STRATEGY

Penrith is a large Regional City with a population of approximately 219,685 and 77,958 rateable properties. The elected Councillors have a responsibility to provide a range of services, both regulated and discretionary, to meet the community's expectations and to responsibly manage over \$2.33 billion worth of assets.

Council's Long-Term Financial Plan has been developed considering past and future efficiency opportunities, maintaining Council's commitment to invest in our infrastructure assets, and providing services to our community in a financially prudent and sustainable way. Penrith City Council has long been faced with the challenge of establishing and maintaining long term financial sustainability as we grow into our Regional City role, cater for the increased populations within both the LGA and the regional catchment that we service, and deal with the increasing demands and expectations of our community.

In 2015 Penrith was deemed 'Fit for the Future' by IPART providing an independent validation of the strategies in place and also the strategies proposed for the future.

Council's submission to IPART included the 2016-17 Special Rate Variation (SRV) and the continuation of AREAS.

The 2016–17 SRV incorporated 4 annual increases of 9.09% in 2016–17, 5.0% in 2017–18, 5.2% in 2018–19 and 5.4% in 2019 and included allocations for the following:

- 1. Asset management, renewal and backlog
- 2. Realignment of service costs
- 3. Increased investment to drive productivity initiatives
- 4. Major Projects and Regional City infrastructure
- 5. Building capacity to respond to emerging priorities

This 2016-17 SRV was one important element of a broader suite of Council strategies and actions

developed over the past few years, including reform of our financial structures and commitment to the continuous pursuit of productivity. Savings from better ways of doing things, harnessing technology improvements, implementing new systems and reviewing service delivery will provide the capacity to continue to service our growing city. The development of the 2022–23 Budget will incorporate annual savings already identified in prior years and will continue to focus on identifying areas where further productivity savings can be achieved.

To clarify our direction, the financial strategies implemented to improve our financial capacity have been summarised under the acronym "Sustain".

Source alternative revenue streams

Undertake whole-of-life project costing

Service reviews and alignment to community needs

Transparency in decision making

Actively manage investments and borrowings

Investigate and advocate for partnership opportunities

Net balance budget

These seven strategies will provide a framework to guide our approach, set outcomes, assist in decision making, and measure success in achieving ongoing financial sustainability.



Where will the money come from? \$384.3m



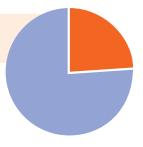
\$148m, 39%

Residential & Business Rates.

Fees & Charges

\$92m, 24%

Development Applications, Waste & Stormwater management Charges, Facility Hire, Childcare fees, Pool and Gym entry fees.



Operating Grants & Contributions

\$9m, 2%

Financial Assistance Grant, Library Subsidy, Childcare Subsidies.

Capital Grants & Contributions

\$43m, 11%

s7.11 Developer Contributions, Roadworks Grants, Other Capital Works Grants



Other Income

\$47m, 12%

Interest Income, Asset Sales, Loan Borrowings.



Net Reserve Movements

\$45m, 12%

Net result of transfers into reserves vs transfers out of reserves.



Where will the money be spent? \$384.3m

Employee Costs

\$131m, 34%

Salaries & Wages, Superannuation, Annual Leave, Long Service Leave, Workers Compensation, Training.



Materials, Contracts & Other

\$92m, 24%

Garbage collection contracts, IT Software Contracts, building maintenance contracts, plumbers, electricians, maintenance and operational materials.



Debt Servicing

\$8m, 2%

Interest and Principal Loan Repayments.



Capital Works

\$153m, 40%

Major Projects, Asset Renewals and Upgrades, Property Development, Plant and Fleet Purchases, Library & ICT Resources



Revenue policy

Each fee or charge is set in accordance with one of the following principles and then revised each year.

The pricing structures currently used are:

PRICING STRUCTURE	PRICING APPLICATION
Direct Cost Recovery Pricing*	Includes the recovery of salary, salary on-costs, and materials directly attributable to the provision of the good or services.
Full Cost Recovery Pricing*	Includes all costs, direct and indirect, incurred in providing the good or service. Indirect costs include a proportion of shared costs (or overheads) which include supply and information technology; the recording and processing of financial information, correspondence, payroll, and personnel data; together with professional management of these systems and costs associated with providing shared buildings and equipment.
External Cost	Price is determined by external parties carrying out the relevant works.
Subsidised (Partial Cost) Pricing	Council only recovers a portion of costs. New services, services located in areas of need within the City, and services from which benefits accrue to the City's community as a whole, are often subsidised. Services described as Community Service Obligations are included.
Rate of Return Pricing	Prices are set to recover an excess over costs that may then be directed to capital improvements/development of similar facilities.
Reference Pricing	Involves the identification of like or similar services in the community followed by the adoption of similar prices to those charged by such services.
Statutory Pricing	Prices are set to comply with statutory legislation.

^{*} Costs are generally recovered through charging methods such as flat fee, period of use, time of use or frequency of use.

As part of the Annual Budget process, Managers review their department's fees and charges. This generally involves recommending revised fee amounts, setting new fees, or removing existing fees for their services. They may also consider applying appropriate index or extend to a full costing or community benefit exercise. The extent of the review is determined by the degree of change that has occurred over the previous year. Where services remain unchanged the fee applicable will normally increase a small amount to reflect the impact of inflation (or wage rises) on the cost of providing the service. For services that are subsidised, the level of subsidy will remain to ensure that the original intent adopted by Council is maintained.

The following factors are to be considered by managers in the setting of proposed fees and charges:

- · Cost of the service or operation
- Other revenue sources which may fund the service
- Laws and Regulations
- Ability of the persons/group using the service to pay
- Benefit to the community (possible subsidy)
- Benchmarking with others providing similar services.

Annual reviews of fees and charges may be as simple as applying an appropriate index or may extend to a full costing or community benefit exercise.

Council may also choose to retain fees and charges at the same level, considering such issues as social factors, community benefit, ability of the user to pay, and the comparative fees charged by others (benchmarking).

RATING INFORMATION

Rating Increase - IPART Rate Peg

The rate peg is announced by December each year for the following financial year and Councils can adopt the rate peg or apply to IPART for a higher increase under a Special Rate Variation (SRV).

IPART announced the 2022–23 rate peg as 1.4% for Penrith City Council on 14 December 2021. This was made up of the standard rate peg for all Councils of 0.7% plus a population factor for Penrith City Council of 0.7%.

Although applications for SRV's are normally required to be made by February, the Office of Local Government and IPART announced in March that they would accept additional applications for SRV's for up to a 2.5% increase only under a condensed application process, due to an abnormally low rate peg and complications resulting from the delay to council elections due to Covid-19.

Council lodged an application for an SRV to increase the rate peg from 1.4% to 2.5% on 29 April 2022 and Council formally resolved to apply for the SRV at the Ordinary Meeting on Monday 2 May 2022.

Applications were considered by IPART after a three week community consultation process. Council has been officially notified by IPART that the application for the SRV has been approved for 2022–23. Council will therefore be permitted to increase rates by 2.5% for 2022–23.

The 2.5% rate increase applies to the total amount of rates that Council can collect above 2021-22 rates, however the change for individual property owners will be different (higher, the same or lower) to this increase due to the changing rates structure (see "Council Rates for 2022-23" below).

Council Rates for 2022-23

In 2021–22 Council commenced the introduction of a phased in discounted Residential rate for rural properties with a planned gradual reduction in rural areas over four years, with an eventual discount of 30% by the fourth year.

The discounted rural rate will be funded by increases to other property owners who will pay an approximate 4% increase including the rate peg each year commencing for four years, excluding property owners on the minimum rate who will only pay a 2.5% rate increase.

In 2021-22 rural property owners received a discount of approximately 4.5% and in 2022-23 the discount will be approximately an additional 2.5%.

Ordinary Rates

Each year Council must determine a Rating Policy for the next financial year. The Local Government Act 1993 provides for a number of rating structures so that councils have the flexibility to develop a structure that best provides equity for their Local Government Area.

Council currently applies a rate structure in which rate assessments are based on property valuations (Ad Valorem) with a Minimum Amount. This means that rates are predominantly based on the land value of the property as determined by the NSW Valuer-General with property owners below a certain land value threshold paying a minimum amount.

Council currently charges rates on three types of Land Categories with two Business and two Residential subcategories:

- a. Residential General, with the following sub-categories:
 - i. Residential Rural Area
 - ii. Residential Rural 2 to 40 Hectares with dwelling
- b. Farmland
- c. Business General, with the following sub-categories:
 - i Penrith CBD
 - ii. St Mary's Town Centre

Pension Rebates

Council provides eligible pensioners a pensioner subsidy. Council's policy provides for a 50% rebate of rates and domestic waste charges to a maximum of \$250. In addition, pensioners are given an additional rebate equivalent to the Stormwater Management Service Charge (applies to urban properties only).

Rates Revenue for 2022-23

Council currently has around 77,958 rateable properties contributing approximately 39% of Council's total revenue. It is expected that both the Penrith CBD Corporation and the St Marys Town Centre Corporation will request a continuation of Business Sub-category rates to fund their respective activities. A total of \$489,743 will be raised from Penrith CBD rates and \$372,750 will be raised from St Marys Town Centre rates being a 2.5% increase from the 2021-22 amounts.

The 2022-23 Budget includes initial estimates for rates income with a net increase of \$8.6m for Rates Income over the original estimate for 2021-22 included. This includes the 2.5% rates increase and predictions for growth of both Residential and Non-Residential rates.

2022-23 RATES LEVY INCOME - 2.5% RATE PEG					
RATE CATEGORY	AD VALOREM RATE\$	MINIMUM RATE 2022-23 \$	MINIMUM RATE INCREASE \$	TOTAL ANTICIPATED GROSS REVENUE \$'000	NUMBER OF PROPERTIES
Residential	0.00350126	1,184.50	28.85	91,893	69,188
Residential – Rural Area	0.00301519	1,184.50	28.85	19,502	4,719
Residential – Rural 2 to 40 Hectares with dwelling	0.00301519	1,184.50	28.85	766	200
Farmland	0.00175063	1,184.50	28.85	3,370	317
Business	0.00566547	1,444.00	35.20	26,163	2,903
Business - Penrith CBD Rate	0.00794016	1,444.00	35.20	3,422	403
Business - St Marys Town Centre Rate	0.00852795	1,444.00	35.20	1,047	228
		TOTAL I	RATING INCOME	\$146,163*	77,958

*N.B. The revenues identified in this section represent the gross anticipated revenues from the Rates Levy on 1 July 2022 prior to the application of Pensioner Subsidies, part year growth, Provision for Doubtful debts, and other subsidies and abandonments. These rates presented are indicative only and are subject to change before the formal rates are adopted at the 27 June 2022 Ordinary Meeting, due to supplementary valuations, categorisation changes and valuation objections processed to 30 June 2022.

Stormwater Management Service Charge (SMSC)

In July 2012, Council replaced stormwater funding from an expiring Special Rate Variation with a new annual charge for urban properties. The introduction of a Stormwater Management Service Charge (SMSC) ensures that programs are provided to deliver a wide range of stormwater management initiatives essential to the health of the catchment and responding to community expectations.

While the maximum charge for urban businesses is capped by legislation at \$25 plus an additional \$25 for each 350 square metres, or part thereof, by which the area of parcel of land exceeds 350 square metres. Council's levy for businesses is currently set below the maximum level at \$22.80 plus an additional \$22.80 for each 350 square metres, or part thereof, by which the area of parcel of land exceeds 350 square metres. When it was introduced, the SMSC contributed by business properties was capped to match the level of revenue paid by businesses for the stormwater components prior to the Special Rate Variation expiring.

The charge for urban residential properties is set at the maximum amount of \$12.50 for residential strata properties and \$25.00 for non-strata residential properties.

Rural properties and vacant properties are exempt from the SMSC. Pensioners are given a rebate equal to the SMSC, so are effectively exempt also.

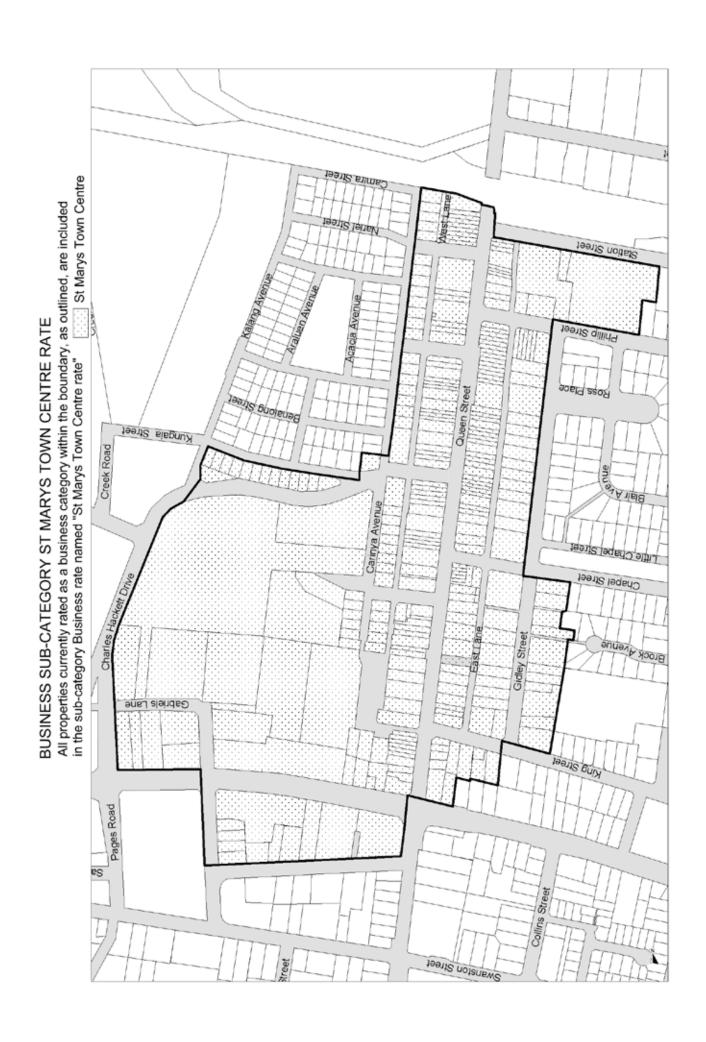
The table below shows the anticipated number of properties to be subject to the annual SMSC, and an estimate of the revenue to be generated in 2022–23. Note that some part year SMSC charges are included for new services that come on throughout the year, so the calculation of the number of assessments by the annual charge does not equate exactly to the forecast revenue totals.

2022-23 ESTIMATED STORMWATER MANAGEMENT SERVICE CHARGE REVENUE

STORMWATER CATEGORY	ANNUAL CHARGE (\$)	NUMBER OF PROPERTIES	2022–23 TOTAL REVENUE (\$)
Urban Residential			
Residential	25.00	45,371	1,336,975
Residential (Strata)	12.50	13,384	180,675
Residential (Pensioner)	25.00*	8,306	-
Residential (Strata - Pensioner)	12.50*	1,232	-
Urban Business			
Business	\$22.80 plus an additional \$22.80 for each 350 square metres or part of 350 square metres by which the area of parcel of land exceeds 350 square metres	3,215	1,048,979
		TOTAL REVENUE	2,566,629

^{*} Council's Policy has provided a 100% rebate for eligible pensioners.

All properties currently rated as a business category within the boundary, as outlined, are included in the sub-category Business rate named "Penrith CBD rate" Evan Street BUSINESS SUB-CATEGORY PENRITH CBD RATE eens Aene



Domestic waste management

Residential properties in the Penrith City Council area, including vacant land, are required to be charged for the provision of a domestic waste management service under the Local Government Act 1993. Council provides a sustainable domestic waste service to maximise potential for diversion of waste from landfill that results in a higher value resource recovery than other Council services. Residents benefit as it minimises the State Waste Levy which targets landfill disposal. The 2022–23 levy is expected to be \$150.78 per tonne. In Penrith City, Waste Levy impacts are significantly lower than most other councils due to the food organics and garden organics (FOGO) resource recovery program, a continuation of the circular economy.

Council's Waste Avoidance and Resource Recovery Strategy adopted in 2017, covers all council managed waste streams including domestic, civic, and public space. The Strategy also provides for improved management of commercial waste where increasing mixed development presents challenges for maintenance of amenity.

Councils' services include collection and processing of a variety of waste streams with each stream sent to an appropriate recycling, composting, processing or disposal facility.

The 3-bin waste collection service for food and garden organics, recyclables and residual waste will be provided to all properties across the City which have suitable kerbside space for bin presentation. In 2019–20, this service was expanded to rural properties and suitable multi-unit complexes. Higher density multi-unit developments and residential flat buildings are provided with a 2-stream service for both recycling and residual waste.

Clean up collections for bulky household waste continue to be provided to households on an on-call basis. Each household with a domestic waste service can book up to 4 clean-ups per annum, after which additional clean-ups can be arranged on a user-pays basis. Multi-unit complexes and Residential Flat Buildings with a suitable bulky waste storage room can have clean-ups undertaken directly from the room on an on-call or scheduled basis.

Waste Services provided in new high density Penrith developments have improved amenity, safety, traffic flow, collection efficiency and resource recovery as well as decreased illegal dumping. When compared to existing high density developments in other areas of Sydney, Penrith developments have significantly improved outcomes due to waste planning efforts.

Waste Services input at pre-lodgement meetings and review of development applications ensures adequate infrastructure for waste management within multi-unit complexes and residential flat buildings. Amenity of new developments built in Penrith City is significantly improved with all waste collections (both bin services and bulky waste collections) undertaken from within the property. Improved safety outcomes are achieved with trucks entering and exiting specifically designed waste loading areas in a forward direction and reverse manoeuvring minimised.

The 2022-23 Domestic Waste Management Charge (DWC) is calculated for full cost recovery of all associated waste provisions. All waste charges are set by Council to cover the cost of domestic waste collection services, clean up, waste processing/disposal, landfill, education, communications, illegal dumping, provision for future waste service planning, new technologies and associated costs.

As required, all service options have been calculated to provide sufficient funds for provision and maintenance of the service with allowances for contingency, weather incident waste response, future waste planning and the impact on Council's roads and infrastructure.

The Fees and Charges section of the 2022-2023 Operational Plan relating to the main services are summarised in the following table:

DOMESTIC WASTE SERVICE					
DOMESTIC WASTE SERVICE – MAIN OPTIONS	RATE PER WEEK \$	ANNUAL CHARGE \$	PERCENTAGE INCREASE (DECREASE) %	ANTICIPATED REVENUE \$	
Vacant Land	1.40	73.00	4.2	81,395	
1 Waste Management Service					
Dom Waste – Sustainable Service	7.98	415.00	1.5	18,566,70	
Dom Waste – War on Waste Service	5.96	310.00	1.3	7,750	
Dom Waste – Large Service	9.67	503.00	1.4	7,279,416	
Dom Waste – Weekly	12.21	635.00	1.4	5,130,165	
Dom Waste – Large Weekly	15.81	822.00	1.4	2,279,406	
Dom Waste – Collect and Return	9.35	486.00	1.5	6,604,852	
			TOTAL*	40,372,924	

^{*} inclusive of income from additional bin options.



Non domestic waste

An annual charge for effluent removal services applies to each residential occupancy with a single or shared pump out septic tank system. This annual charge is subsidised by Council for properties that do not have access to sewer through the general rates base. A fortnightly or weekly collection service may apply to single residential occupancies on separate parcels of land subject to Council's Guidelines for Effluent Removal Services. Additional pump-out services are subject to an additional charge.

The full cost recovery rate applies to all properties that have access to the sewer and the 2022-23 Fees and Charges includes the following charges:

WASTE MANAGEMENT SERVICE					
WASTE MANAGEMENT SERVICE	RATE PER WEEK \$	ANNUAL CHARGE \$	PERCENTAGE INCREASE (DECREASE) %	ANTICIPATED REVENUE \$	
Unsewered Areas					
1 Waste Management/ Weekly Sullage Service	32.00	1664.00	2.5	26,624	
1 Waste Management/Fortnightly Sullage Service	15.98	831.00	2.5	9,972	
			TOTAL	36,596	

The charge to residents using Council's sullage removal service was previously subsidised by the domestic waste management charge paid by all residential ratepayers. Due to a change to the Local Government Act, Council was unable to continue this practice from 2004-05. A special rate variation of 1.32% was applied for and received to subsidise the cost of this service for those households not having access to sewerage services.

Each year funding for the sullage services is increased by the IPART rate increase, however as more households connect to the sewer the subsidy required will decrease. From 2007-08 it was agreed that Council would retain the current special rate variation and apply any surplus funds to environmental projects throughout the City with these funds to be retained in the Environment/ Sullage Reserve. The 2022-23 Budget includes funding of \$ 1,037,395 for a number of previously General Revenue funded projects from this Reserve where the projects have been identified as having an environmental basis.

Projects proposed to be funded from Reserve in the 2022-23 Budget are:

- Urgent tree removal \$110,000
- Support of Bushcare Groups \$50,000
- Waterways maintenance \$15,000
- · Biodiversity Operational Budget \$20,000
- Urban drainage maintenance/ embellishment - \$400,000
- Weekend litter removal \$39,186
- On-site sewer management \$193,710
- RID Squad contribution \$84,000
- Biodiversity staff \$125,499

ON SITE SEWERAGE					
SEWER MANAGEMENT SYSTEMS PERIODIC CHARGES	2022-23 FEE \$	2022-23 ANTICIPATED REVENUE \$			
Approval to Operate a Sewage Management System (including one inspection) Domestic	90.00	100,000			

Borrowings

Council's borrowings are monitored by the Office of Local Government (OLG). Council advises the OLG of its Borrowing Program on an annual basis and Council's proposed Borrowing Program for 2022–23 will be included in the 2022–23 Original Budget. In past years, loans were obtained from various financial institutions and secured by a charge on Council's income. Since June 2018 borrowings for new infrastructure has been able to be financed through the NSW Treasury Corporation Loan Facility (TCorp). Council qualified for access to the Facility in 2016 by being assessed as Fit for the Future. A quotation process for new borrowings is undertaken with financial institutions and TCorp, where the purpose is for new infrastructure.

Council's revised Borrowing Strategy included reducing the annual Infrastructure Borrowing Program from \$3.2m to \$2.2m in 2015–16 and reduced thereafter to nil by 2020–21. It should be noted, Council achieved this goal with nil borrowings required from 2018–19, two years ahead of schedule.

New borrowings for major infrastructure projects must be supported by a comprehensive business case. Any additional projects, above the borrowing targeted by the Debt Reduction Policy, will be included in accordance with a practice of utilising additional loan funds only where there will be a positive net cash flow achieved. The annual borrowing program also includes the refinancing of existing loans due for renewal.

Borrowing levels for the recent years are shown in the following table:

NEW MONEY BORROWINGS PROPOSED 2021-22 **NEW MONEY** 2020-21 **BORROWINGS City Park** 4.0 4.0 **Soper Place** 20.0 Multi-Deck Car Park Regatta Park 3.8 **Soper Place** 27.7 Commercial **Emu Plains** 30.0 **Employment** Precinct TOTAL O 24.0 37.8

Grants

Grant income of \$29.1m is anticipated to be received from various Federal and State Government Departments to fund capital and operational projects during 2022–23. This figure represents a decrease of \$16.8m (37%) compared with the previous financial year's original budget.

The decrease in grant funding from 2021-22 has been impacted by the following:

- The 2021-22 budget included once- off funding from Transport for NSW under the Active Transport Program (\$1.2m), and the final allocation for the Federal Government Local Road and Community Infrastructure Program phase 1 and 2 (\$5.2m).
- The final allocations in 2021-22 of the Department of Premier and Cabinet Western Parkland City Liveability Program for Regatta Park project (\$6.3m); the Department of Infrastructure, Transport, Cities and Regional Development Western Sydney Infrastructure Plan Local Roads program (\$1.7m); and the Planning, Industry and Environment Metropolitan Greenspace Program for the Great River Walk project along Nepean Avenue (\$1.25m).
- The 2022-23 budget includes a reduction to Financial Assistance Grant (FAG) income of approximately \$9m due to advance payment of the estimated 22-23 Grant. The advance payment of represents approximately 75% of councils estimated 2022-23 entitlement with the balance of councils FAG income to be received in quarterly instalments during the 2022-23 financial year.

SCHEDULE OF GRANTS INCLUDED IN 2022–23 BUDGET	\$'000
Traffic Management, Parking and Road Safety	10,787
Recreation and Leisure Facilities	7,349
Roads, Footpath and Buildings	3,146
Financial Assistance Grant	2,306
Other	2,187
Penrith Performing and Visual Arts	1,173
Libraries	630
Community Safety	556
Children's Services	538
Emergency Services Management	287
Community and Cultural Development	169
City & Regional Planning	50
Pensioner Rate Subsidy	29,199

FInancial Assistance Grant

The Financial Assistance Grant consists of two components:

- 1. a General component (\$8.77m) and
- 2. a Roads component (\$2.78m).

Local Government Financial Assistance grants are general purpose grants that are paid to local councils under the provisions of the Commonwealth Local Government (Financial Assistance) Act 1995. The calculation of the grant is an extremely complex exercise and Council has no control over many of the factors. In addition, each year an adjustment is required for the previous year's grants that takes into account variations in the actual CPI and population shares compared to the estimates used to determine that year's grants.

The NSW Local Government Grants commission has been working over a number of years to refine and improve its calculations consistent with National principles and NSW policy to allocate grants, as far as possible, to councils with the greatest relative disadvantage; for example, those with small and declining populations, limited revenue raising capacity, and relative isolation. The Commission advises councils to use caution when budgeting for the following year's grant.

As part of the 2022-23 Annual Budget process, no indexation will be applied to the previous year's actual unadjusted grant, for both the General and Roads components.

Reserves

An integral part of Council's financial capacity is the administration of funds held for specific purposes. Council holds these funds in reserves and differentiates them into External & Internal Restrictions. External Restriction accounts have been established to control specific receipts and payments made by Council. These funds are tied in nature and carry specific conditions of use, which are managed throughout the budget process. Internal Restrictions are aimed at supporting a self-funding strategy concept whereby agreed funds are transferred into each reserve and utilised for a specific purpose.

Total reserves are budgeted to fall to \$113.6m by 30 June 2023 (\$119.3m in 2021-22 original budget). Of this amount, \$76.7m (\$86.0m in 2021-22) will be held in reserves required by external legal obligations (mainly development contributions) and \$36.9m (\$33.4m in 2021-22) in accordance with Council resolutions and policy.

BUDGETED POSITION	ORIGINAL 2021-22 \$'000	ORIGINAL 2022-23 \$'000
-------------------	-------------------------------	-------------------------------

Externally Restricted Cash Reserves:

Development Contributions	46,618	57,859
Other	39,357	18,759
Internally Restricted Cash Reserves	33,356	36,942
TOTAL CASH RESERVES	119,331	113,560



2022-23 RES	ERVE MOVE	MENTS BUDG	ET	
RESERVE	OPENING BALANCE	BUDGETED TRANSFERS TO	BUDGETED TRANSFER FROM	CLOSING BALANCE
INTERNAL RESERVES				
Assets and Construction				
Car Parking/Traffic Facilities	1,077,104	1,001,256	605,297	1,473,063
ICT Reserve	66,197	6,444,112	6,470,013	40,296
Library Reserve	384,950	100,000	_	484,950
Major Projects Reserve	(8,108,316)	3,663,145	3,295,044	(7,740,215)
OOSH Bus Fleet Replacement Program	116,494	45,000	125,000	36,494
Plant and Motor Vehicle Replacement Reserves	(27,650)	486,537	2,230,000	(1,771,113)
City Economy and Planning				
City Planning	155,070	219,712	479,088	(104,306)
Economic Initiatives Reserve	83,633			83,633
Committee Closures				
Alister Brass Foundation	87,205	1,374	-	88,579
S377 Committee Closure Proceeds	95,594	_	-	95,594
Community Facilities				
Cemetery Reserve	659,235	5,806	_	665,041
Children's Services Reserves	76,189	_	-	76,189
Employment				
Employee's Leave Entitlements	5,911,686	_	-	5,911,686
Salary System Training and Development Reserves	10,000	50,000	-	60,000
Environmental Programs Environmental Awareness Programs	801,308	_	275,078	526,230
Environmental Protection	227	-		227
Stormwater Management Service Charge	2,445,585	2,347,489	2,186,097	2,606,977
otormwater Management Service Charge	2,440,000	2,047,400	2,100,007	2,000,077
Financial Management		1		
COVID-19 Impact	(3,878,264)	500,000	-	(3,378,264)
Financial Assistance Grant in Advance	9,066,776	-	9,066,776	
Financial Management Reserves	12,331,623	4,665,670	1,268,889	15,728,404
Grant Funded Projects Reserve	241,189	50,000	90,000	201,189
Productivity Revolving Fund	600,000	-	-	600,000
Property Development Reserve	19,077,260	8,235,865	24,298,851	3,014,274
Special Rate Variation 2016-17	4,746,390	17,920,942	16,490,722	6,176,610
Additional Special Variation 2022-23	-	1,578,835		1,578,835
Sustainability Revolving Fund	1,578,134	683,344	-	2,261,478

2022-23 RES	ERVE MOVE	MENTS BUDG	ET	
RESERVE	OPENING BALANCE	BUDGETED TRANSFERS TO	BUDGETED TRANSFER FROM	CLOSING BALANCE
INTERNAL RESERVES				
Legal and Governance				
Election Reserve	60,966	340,222	-	401,188
Insurance Reserves	2,754,655	300,000	2,461,046	593,609
Legal Reserve	397,323	850,000	_	1,247,323
Other				
Heritage Assistance Project	61,982			61,982
International Relationships	217,095	_	_	217,095
Penrith Valley Regional Sports Centre	(1,060,195)	57,803	_	(1,002,392)
Revote Reserve	869,724		865,922	3,802
Town Centre Review and Administration	72,525			72,525
Voted Works	525,499	159,000	_	684,499
TOTAL INTERNAL RESERVES	51,497,193	49,706,112	70,207,823	30,995,482
INTERNAL LOANS				
Costs to Advance Next Years Projects	(691,386)	300,000	_	(391,386)
Penrith Regional Gallery	(221,610)	13,650	_	(207,960)
Public Open Space Reinvestment Project	(2,019,469)	-	-	(2,019,469)
Waste Bins New Contract	(5,410,637)	757,424	-	(4,653,213)
Woodriff Gardens Facility Development	(74,514)	23,364	_	(51,150)
TOTAL INTERNAL LOANS	(8,417,616)	1,094,438	-	(7,323,178)
Section 7.11 in deficit internal loan	(4,262,263)	_	(83,974)	(4,178,289)
TOTAL INTERAL RESERVES AND LOANS	38,817,314	50,800,550	70,123,849	19,494,015



2022-23 RESI	ERVE MOVE	MENTS BUDG	ET	
RESERVE	OPENING BALANCE	BUDGETED TRANSFERS TO	BUDGETED TRANSFER FROM	CLOSING BALANCE
EXTERNAL RESERVES				
Development Contributions				
Civic Improvement s7.11	(421,318)	115,000		(306,318)
Claremont Meadows s7.11	2,240,170		283,328	1,956,842
Cultural Facilities s7.11	(1,841,125)	220,000		(1,621,125)
Erskine Business Park s7.11	593,639			593,639
Glenmore Park Stage 2 s7.11	144,630	1,651,760	323,712	1,472,678
Kingswood Neighbourhood Centre s7.11	1			1
Lambridge Industrial Estate s7.11	(1,788,530)			(1,788,530)
Mamre Road Precinct s7.11	(192,125)		180,738	(372,863)
Penrith City District Open Space s7.11	39,266,759	2,839,138	3,191,003	38,914,894
Penrith City Local Open Space s7.11	2,574,780	300,000	218,504	2,656,276
Waterside s7.11	242,654	-		242,654
WELL Precinct s7.11	8,343,237		230,236	8,113,001
Non Residential Development s7.12	2,633,889	1,500,000	225,000	3,908,889
Planning Agreements s7.4	(19,165)		70,288	(89,453)
Funding for s7.11 Plans in deficit	4,262,263	_	83,974	4,178,289
TOTAL DEVELOPMENT CONTRIBUTION RESERVES	56,039,759	6,625,898	4,806,783	57,858,874
		,		
Other External Reserves				
Waste Disposal Reserve	18,579,065	4,673,288	13,426,721	9,825,632
Environment / Sullage Reserve	177,935	1,008,563	1,037,395	149,103
Unexpended Loans	18,578,650	37,800,000	56,214,503	164,147
Unexpended Grants	2,478,471	23,702,454	23,973,528	2,207,397
Contributions	7,040,339	3,957,086	4,333,893	6,663,532
Waste and Sustainability Improvement Payments	(251,111)	_	_	(251,111)
TOTAL OTHER EXTERNAL RESERVES	46,603,349	71,141,391	98,986,040	18,758,700
TOTAL EXTERNAL RESERVES	102,643,108	77,767,289	103,792,823	76,617,574
		,		
Other Internal Reserves/Committees				
Bonds and Deposits	16,829,799	_	-	16,829,799
Children's Services Cooperative Reserves	235,300	103,943	170,499	168,744
Other (Committees)	431,631	18,235	-	449,866
TOTAL OTHER INTERNAL RESERVES	17,496,730	122,178	170,499	17,448,409
GRAND TOTAL OF RESERVES	158,957,152	128,690,017	174,087,171	113,559,998
Controlled Entity				
Total Controlled Entity	-	81,639		81,639
RESERVE MOVEMENTS PER BUDGET		128,771,656	174,087,171	.,,
REGERVE MIGVEMENTS FER BODGET		120,771,030	17-1,007,171	



Long term financial plan

As part of the Council's Resourcing Strategy, Council prepares a 10-year Long Term Financial Plan (LTFP) which is updated annually as part of the development of the Annual Budget. The aim of the LTFP is to ensure that Council identifies financial issues at an early stage and reviews their effect on future activities. The LTFP must be reviewed in detail as part of the four yearly review of the Community Strategic Plan.

The LTFP process involves four main elements:

- Planning Assumptions
- Revenue Forecasts
- Expenditure Forecasts, and
- Sensitivity Analysis

The LTFP is a key tool for the development and monitoring of Council's Financial Strategy. The Plan outlines Council's capacity to manage assets and deliver services over the next ten years. Council has a responsibility to manage its resources and finances to ensure its long-term sustainability. Recent actions by Council, including the 2016–17 SRV, has positioned the LTFP to demonstrate that Council has the capacity to manage its finances and deliver the services and programs identified in the Community Strategic Plan and Delivery Program.

Council's LTFP is based on a set of assumptions which generally relate to those elements that are most likely to affect the overall outcome of the model. Future years' forecasts are linked to the Operational Plan and provide a means of assessing the long-term financial implication of current year decisions. Assumptions made in the plan includes long term forecasts of:

- Rating revenue
- Development growth
- Investment return
- Financial Assistance Grant
- Employee costs
- CPI or other agreed indexations
- Capital works and services programs
- Asset management programs
- Anticipated loan programs
- Debt servicing
- Fees and Charges movements
- Changes identified through ongoing improvement and review of services

Detailed modelling (5-10 years) is also undertaken for ICT, Major Projects, and Property Development which is then incorporated into Council's LTFP.

It is important to keep in mind when projecting budgets over such a long period that estimates can alter significantly when assumptions are reviewed, particularly when the variances apply to larger items such as employee costs or rating income.

However, the LTFP remains an important planning tool and is regularly updated with current data to ensure its usefulness in providing information for Council's financial planning decisions.

Further details on Council's LTFP may be found in the Resourcing Strategy.



OPERATIONS FROM ORDINARY ACTIVITIES	2022-23	2023-24	2024-25	2025-26	2026-27	2027-28	2028-29	2029-30	2030-31	2031-32
Operating Expenditure										
Employee Costs	135,975	139,859	143,289	147,486	152,109	156,933	161,913	162,051	172,356	177,830
Interest Charges	1,233	2,883	4,261	5,984	5,749	5,513	3,790	3,579	3,368	3,151
Depreciation and Amortisation	47,328	48,656	51,214	52,925	54,513	56,140	608'29	59,520	61,273	93'029
Materials and Contracts	78,740	81,348	84,939	86,281	88,954	91,552	95,684	96,994	268'66	102,742
Other Expenses	13,104	13,354	13,627	13,866	14,088	14,315	14,548	14,786	15,029	15,279
Net (Loss)/Gain from the Disposal of Assets	554	1	588	602	615	629	643	657	672	687
Total Operating Expenditure	276,934	286,100	297,918	307,144	316,027	325,083	334,387	342,587	352,595	362,746
Operating Revenue										
Rates and Annual Charges	188,571	194,438	200,351	206,407	213,634	221,071	228,707	236,557	244,570	252,875
User Charges and Fees	45,485	47,586	48,983	50,706	52,007	53,364	54,769	56,223	57,850	59,410
Interest Income	3,175	3,433	3,666	4,006	4,347	4,688	4,686	4,683	4,681	4,678
Operating Grants and Contributions	9,130	16,795	16,619	16,374	16,376	16,378	16,380	16,382	16,384	16,387
Other Revenue	6,415	7,289	8,705	9,575	10,126	10,332	10,542	10,757	10,978	11,204
Net Gain from the Disposal of Assets	1	5,082	1	1	1	ı	ı	I	1	ı
Total Operating Revenue	252,777	274,623	278,323	287,068	296,491	305,832	315,083	324,603	334,462	344,554
Result before Capital Grants and Contributions	(24,157)	(11,477)	(19,595)	(20,076)	(19,536)	(19,251)	(19,303)	(17,984)	(18,133)	(18,192)
Capital Grants & Contributions	42,806	42,833	33,861	32,099	33,603	32,343	33,752	36,100	32,905	32,974
Operating Result	18,648	31,356	14,266	12,023	14,067	13,092	14,448	18,117	14,773	14,782

PENRITH CITY COUNCIL - 10 YEAR	CI - 10		ANCIAL PI	LAN FOR	THE YEAR	S ENDING	30 JUNE	FINANCIAL PLAN FOR THE YEARS ENDING 30 JUNE 2032 \$'000	000	
OPERATIONS FROM ORDINARY ACTIVITIES	2022-23	2023-24	2024-25	2025-26	2026-27	2027-28	2027-28 2028-29	2029-30 2030-31	2030-31	2031-32
Funding Statement (Sources & Application)	ion)									
Add back non funded items	52,197	48,026	56,395	58,269	60,025	61,826	63,674	692'29	67,513	69,493
Funds received from Sale of Assets	5,548	8,218	2,504	1,718	1,718	58,452	1,718	2,118	2,804	2,118
Loans Received	37,800	30,000	37,228	1	1	1	1	1	1	1
Budget (Surplus) / Deficit										
Funds Transferred (to)/from Reserves held	45,316	2,457	(4,946)	(7,797)	(12,111)	(37,051)	(14,489)	(18,274)	(15,009)	(17,523)
Net Fund Available	159,508	120,057	105,447	64,213	63,698	96,319	65,352	67,530	70,081	68,871
Application of Funds										
Assets Acquired	(153,064)	(139,155)	(123,781)	(82,206)	(82,244)	(83,936)	(80,572)	(82,870)	(85,130)	(83,684)
Internal Loans	18	16	94	77	75	77	79	82	84	87
Loan Repayments Made	(6,526)	(5,995)	(6,256)	(6/3/9)	(5,702)	(35,681)	(5,066)	(4,661)	(4,872)	(2,088)
Total Application	(159,508)	(145,058)	(129,943)	(88,508)	(87,872)	(119,540)	(85,558)	(87,449)	(89,917)	(88,685)
Net Costs funded from Rates & Other Untied Income	0	(25,001)	(24,496)	(24,296)	(24,173)	(23,221)	(20,207)	(19,919)	(19,836)	(19,815)

Asset renewal and replacement program

Asset Management remains a key focus of Council's Community Strategic Plan, with funds committed in recent years for substantial increases in road maintenance and building asset renewal.

ROADS ASSET RENEWAL

Council's established policy has been to maintain, and where possible increase its annual allocation for the maintenance of roads to prevent a decline in the overall condition of the City's roads.

The Australian Road Research Board survey vehicle completed a survey of the City's Road Network in 2005 and this formed the basis for Council's commitment to increase resources for road assets to \$10m per annum by June 2009. The increased funding to achieve this target was phased in over four years with 2008-09 being the final year having a total of \$10.27m allocation for Road Asset Renewal.

Further road network surveys have been undertaken in 2013 and in 2020. An analysis of the latest survey, together with modelling of future condition based on current funding levels indicated that the network can be maintained in its current condition if current funding levels (indexed) are maintained. The road length has increased by 105km since 2005 to a total of 1200km in 2021. Currently components of this budget allocation are indexed to cover increases in materials and also to fund new assets built or dedicated to Council.

Funding of approximately \$16.4m is provided in the 2022-23 Budget for Roads Asset Renewal works. This includes the annual Federal Government Roads to Recovery Program funding from 2019-20 to 2023-24.

BUILDING ASSET RENEWAL

Council owns and operates a property portfolio of over 300 buildings with a replacement value of over \$400m (excludes commercially managed properties). Routine building maintenance is provided for within operational budgets. Following the Asset Renewal and Established Areas Strategy SRV rise approved in 2006-07, the Building Asset Renewal Program achieved the required funding of \$1.5m in 2008-09 (indexed from 2015-16). The 2011-12 SRV included a further \$400,000 annually from 2011-12 onwards in addition to the 2016-17 SRV annual allocation of \$4m starting from 2018-19 for the Building Asset Renewal Program.

Funding of \$8.9m is provided in the 2022-23 Budget for the Building Asset Renewal Program with further program details provided in Schedule 1.

PARKS ASSET RENEWAL

Parks assets include playground equipment, fencing, sports ground flood lighting, irrigation systems, signage, park furniture and seating, shade structures, and sporting field surfaces.

Previously, fixed assets in parks had either been repaired or replaced using funds from the Parks Operational Budget. In some situations, parks assets have been replaced using funds in the Capital Works Program. Using funds from the Parks Operational budget for asset renewal is ineffective in preserving assets over the long term and puts pressure on the delivery of the specified standard of service for ongoing park mowing and maintenance.

Prior to the 2011–12 SRV the annual allocation to Parks Asset Renewal was \$250,000. The SRV included an additional \$480,000 annually for the Parks Asset Renewal Program from 2011–12 increasing to \$530,000 in 2015–16 and then indexed annually. This brings the proposed allocation in the 2022–23 Budget for parks asset renewal works to \$3.96m.

PATH PAVING PROGRAM

Prior to the development of the 2007-08 Management Plan, the Footpath Paving Program received an annual general revenue allocation of \$750,000. This allocation was to fund the identified Footpath Paving Program which required the continuation of this allocation up to and including 2012-13, for a total of \$4.5m.

A strategy was proposed and subsequently implemented to accelerate this program through loan borrowings to fund a \$4m program over two years. The loan repayments generated by borrowing for the accelerated program are being funded through general revenue and total \$600,000 from 2012-13. This strategy identified that at the completion of the program a need would remain to provide additional footpaths and proposed that an annual allocation of \$150,000 be provided. This annual program of \$150,000 is primarily focused on missing links in the existing network available to pedestrians.

A growing demand from the community for a broader network of shared pathways to provide dual service for pedestrians and cyclists was identified in 2010. On this basis the 2011–12 SRV included additional annual funding of \$640,000 to advance the key elements of the priority network of shared pathways, and \$320,000 to fund maintenance and renewal of Council's path network from 2013–14 onward.

In the 2022-23 Budget the total allocation to path paving, shared pathways and pathway modification and improvement is \$915,000.

ASSET REPLACEMENT PROGRAMS

Council over recent years has developed several asset replacement and refurbishment programs. In its Strategic Plan Council has identified Asset Management as a major issue and set an objective to "Maintain assets to agreed standards". Current asset replacement programs include:

Plant

This comprehensive program is based around the individual plant life cycles. Council charges all jobs plant hire where plant is used. The internal plant hire rates are set for full cost recovery. This includes depreciation and end of life replacement. Excess funds recovered are transferred to reserve for future plant purchase allocations. All plant is purchased through a competitive tender or government contract and disposed of via auction.

Motor Vehicles

Council purchases all motor vehicles through the NSW Government's prequalification scheme or competitive quotes and disposes of them by auction at optimal replacement points. The current change-over period for the light vehicle fleet is two years and nine months.

Computer Equipment

Council's computer equipment replacement program will continue to align with the new ways of working and assist our staff in finding balance. All aging surface devices will be replaced with the standard device to bring further consistency across the fleet. The new standard devices are more robust, faster, and secure.



Capital and operating projects

The 2022-23 Operational Plan includes Capital and Operating projects which may be categorised as follows:

- Established Annual Works Programs, encompassing a number of specific projects or capital works, which by policy have a 'notional' funding level assigned in the initial preparation of the Plan, which may then be approved or varied by the Council (further comments below).
- S7.11 (formerly s94) projects allocating s7.11 developer contributions as per adopted plans.
- 3. One-off projects including those linked to grants, contributions, and reserves.

ESTABLISHED CAPITAL WORKS PROGRAMS

Funding for the established annual works programs, noted above, is drawn from Council's General Revenue (which can be applied to priorities at Council's discretion), Grants (normally 'tied' to a particular purpose), Section 7.11 Contributions (required to be used for works proposed in the relevant s7.11 Plan), and Reserves. In each case, specific projects or works within the particular program are recommended to Council for the coming year. Council has the opportunity, according to its contemporary priorities, to adjust the program either in its funding level or by the addition or deletion of particular components.

Once the 2022-23 Operational Plan has been adopted, projects may be added to these programs by Council decisions reflecting consideration of the annual Operational Plan, through Revotes, through re-allocation of savings in the Quarterly Reviews, or Voted Works allocations

These programs and their funding levels for 2022-23 include:

ESTABLISHED CAPITAL WORKS PROGRAM

PROGRAM	\$′'000
Roads Reconstruction	2,476
Path Paving Program	150
Shared Pathways	190
Building Asset Renewal	5,368
Urban Drainage Construction Program	956
Traffic and Transport Facilities Program	449
Construction of Bicycle Facilities	30
Park Asset Renewal	769
Bus Shelters Program	85
Desktop Hardware / Devices	422
Library Resources - Capital	535
Neighbourhood Renewal	95

In addition, the Federal Government funded Roads to Recovery Program (\$1,552,275) is separately identified in the Capital Projects listing.

SECTION 7.11 (FORMERLY S94) PROJECTS

Section 7.11 of the Environmental Planning and Assessment Act (s7.11) allows Council to require the payment of a contribution towards the provision of public amenities and services, if a proposed development is likely to require the provision of, or increase the demand for, such amenities and services. In order to levy s7.11 contributions, Council must first prepare and adopt a plan detailing the additional infrastructure that will be required and the cost of providing it. At certain times it may be necessary to re-exhibit adopted plans where there are fundamental changes to the plan e.g., increased cost of providing the asset or changes to the laws governing the management of contribution plans.

A summary of the Section 7.11 Program Capital Works Expenditure for 2022-23 under each relevant Plan is provided below:

2022-23 PLAN / PROJECT	BUDGET (\$)			
Penrith City Local Open Space				
Boronia Park Precinct Upgrade	75,000			
Mayoral Youth Challenge - Wilson park	143,504			
Total Penrith City Local Open Space	218,504			
Total Penrith City Local Open Space				
Harold Corr Synthetic Track Upgrade	2,321,399			
Gipps Street Recreation Precinct	738,155			
Total Penrith City District Open Space	3,059,554			
TOTAL S7.11 PROJECTS	3,278,058			

A summary of Capital and Operating Projects by Service is set out on the following pages. Specific programs are set out in Schedule 1.

CAPITAL PRO	OJECTS	
DESCRIPTION	BUDGET\$	FUNDING SOURCE
Children's Services		
Building Upgrades	240,000	Contribution
CS IT Replacement Capital	25,000	Contribution
OOSH Bus Fleet Replacement	150,000	Asset Sales / Reserve
CS Playground Upgrades	360,000	Contribution
TOTAL CHILDREN'S SERVICES	775,000	
City Planning		
Voluntary Planning Agreement Management Software	96,247	Developer Contribution
TOTAL CITY PLANNING	96,247	
Civil Maintenance, Renewal and Construction		
Construction of Bicycle Facilities	30,000	General Revenue
Rural Roads Resealing	59,500	General Revenue
Road Resealing/ Resheeting (Pt AREAS)	4,830,767	General Revenue / SRV / Res
Dedication - Subdivision Roads	8,000,000	Contribution
Dedication - Drainage Works	6,000,000	Contribution
Rural Roads Widening	156,000	Contribution
Traffic Facilities - Regulatory	492,000	Contribution
Roads Reconstruction	2,475,926	General Revenue / Contribution
Shared Pathways	190,000	General Revenue
Urban Drainage Construction Program	956,000	General Revenue / Reserve
Traffic and Transport Facilities Program	448,743	General Revenue / Reserve
Footpath Delivery Program	150,000	General Revenue
Roads to Recovery	1,522,275	Grant
Shared Path Great Western Highway Emu Plains to Glenbrook	1,623,349	Grant
TOTAL CIVIL MAINTENANCE, RENEWAL AND CONSTRUCTION	26,934,560	
Community Facilities and Recreation Operations		
Neighbourhood Centres/Halls Improvements	99,048	General Revenue
TOTAL COMMUNITY FACILITIES AND RECREATION OPERATIONS	99,048	
Community Facilities and Recreation Planning		
Chapman Gardens Precinct Upgrade	750,000	Grant
TOTAL COMMUNITY FACILITIES AND RECREATION PLANNING	750,000	
Community Resilience (Community Safety)		
Kingswood Shops CCTV	8,000	Grant
TOTAL COMMUNITY RESILIENCE (COMMUNITY SAFETY)	8,000	

CAPITAL PROJECTS				
DESCRIPTION	BUDGET\$	FUNDING SOURCE		
Community Positiones (Neighbourhead Panawal)				
Community Resilience (Neighbourhood Renewal)	05 000	One and Davidson		
Neighbourhood Renewal	95,000	General Revenue		
Mayoral Youth Challenge	363,825	General Revenue / Developer Contribution / Reserve		
Wilson Park Co-Design ECP	147,000	Developer Contribution / Grant		
Illawong Reserve Playground Upgrade CBP21	100,000	General Revenue / Grant / Reserve		
Wilson Park Co-design CBP21	15,000	Grant		
TOTAL COMMUNITY RESILIENCE (NEIGHBOURHOOD RENEWAL)	720,825			
Design and Projects				
Soper Place Multi Deck Carpark	16,328,650	Loan		
Regatta Park - Stage 1	10,500,000	Grant / Reserve / Loan		
Gipps Street Recreation Precinct	12,900,000	Grant/Dev Contr/Reserve		
City Park	8,335,853	Grant / Loan		
Harold Corr Synthetic Track Upgrade	4,121,399	Contribution / Grant / Dev Contr		
Dunheved Road Upgrade	2,727,160	Grant		
Hickeys Lane Amenities Renewal	2,017,000	Grant / SRV / Reserve		
Boating Now Round 3 Kayak Launch	489,849	Grant / Reserve		
Bill Ball (Cook Park) Oval Upgrade	560,000	Grant / Reserve / Contribution		
Ched Towns Amenity Renewal & Upgrade	1,653,213	Grant / SRV		
Cooling the City Strategy Green Infrastructure Project	39,572	Grant		
Monfarville Amenity Building Upgrade	307,828	SRV / Reserve		
St Marys Hall Network Upgrades	599,318	Grant		
Nindi Crescent Renew Play Equipment & Softfall	75,000	Grant		
Kingsway North (Touch) Field Upgrades	250,616	Grant		
Surveyors Creek Softball Facility	292,000	Grant		
Trinity Drive Reserve Renewal	1,200,034	Grant / Reserve		
Pauline Fields Park Renewal	50,000	Reserve		
JSPAC Q Theatre Lighting and Seating Replacement	125,000	Contribution		
Boronia Park Precinct Upgrade	115,000	Developer Contribution / Grant		
Patterson Oval Cricket Practice Facility Upgrade	53,000	Grant		
Cook Park, St Marys-Playspace Enhancement	100,000	Grant / Reserve		
Surveyors Creek Softball Facility, Glenmore Park - Field Upg	30,000	Grant		
Kevin Dwyer Fields-New aluminium goalpost & ball fencing	25,000	Grant		
Cook & Banks Cricket Practice Facility Upgrade	60,635	Grant		
TOTAL DESIGN AND PROJECTS	62,956,127			
Environment Health (Biodiversity)				
Stormwater Work Improvement Program	385,670	Reserve		
TOTAL ENVIRONMENT HEALTH (BIODIVERSITY)	385,670			

CAPITAL PROJECTS				
DESCRIPTION	BUDGET\$	FUNDING SOURCE		
Floor and Dignt Management		,		
Fleet and Plant Management	0.500,150	Asset Cales / Can Day / Decamin		
Plant Replacement	2,590,150	Asset Sales / Gen Rev / Reserve		
Motor Vehicle Purchases	1,794,000	Reserve / Other		
TOTAL FLEET AND PLANT MANAGEMENT	4,384,150			
Floodplain and Stormwater Management				
Rickabys Creek Catchment Flood Study	120,000	Grant / Reserve		
TOTAL FLOODPLAIN AND STORMWATER MANAGEMENT	120,000			
Information Technology				
Desktop Hardware / Devices	422,046	Reserve		
Server Infrastructure	193,068	Reserve		
TOTAL INFORMATION TECHNOLOGY	615,114			
Libraries				
Library Resources - Capital	534,910	General Revenue		
Library Special Purpose Projects -Building	30,000	Grant		
Library Management System	79,500	General Revenue / Grant		
TOTAL LIBRARIES				
TOTAL LIBRARIES	644,410			
Property Development and Management	644,410			
	1,253,400	Reserve		
Property Development and Management	·	Reserve Reserve		
Property Development and Management Henry Street Penrith	1,253,400	Reserve		
Property Development and Management Henry Street Penrith Erskine Pk Urban Reinvestment	1,253,400	Reserve		
Property Development and Management Henry Street Penrith Erskine Pk Urban Reinvestment Commuter carpark upgrade- Cox Ave Kingswood	1,253,400 1,000,000 144,453	Reserve Grant		
Property Development and Management Henry Street Penrith Erskine Pk Urban Reinvestment Commuter carpark upgrade- Cox Ave Kingswood Commuter carpark upgrade - St Marys	1,253,400 1,000,000 144,453 144,453	Reserve Grant Reserve		
Property Development and Management Henry Street Penrith Erskine Pk Urban Reinvestment Commuter carpark upgrade- Cox Ave Kingswood Commuter carpark upgrade - St Marys Green Innovations Soper Place Revitalisation	1,253,400 1,000,000 144,453 144,453 90,000	Reserve Grant Reserve Reserve		
Property Development and Management Henry Street Penrith Erskine Pk Urban Reinvestment Commuter carpark upgrade- Cox Ave Kingswood Commuter carpark upgrade - St Marys Green Innovations Soper Place Revitalisation Emu Plains Employment Precinct	1,253,400 1,000,000 144,453 144,453 90,000 45,225,723	Reserve Grant Reserve Reserve		
Property Development and Management Henry Street Penrith Erskine Pk Urban Reinvestment Commuter carpark upgrade- Cox Ave Kingswood Commuter carpark upgrade - St Marys Green Innovations Soper Place Revitalisation Emu Plains Employment Precinct TOTAL PROPERTY DEVELOPMENT AND MANAGEMENT	1,253,400 1,000,000 144,453 144,453 90,000 45,225,723	Reserve Grant Reserve Reserve		
Property Development and Management Henry Street Penrith Erskine Pk Urban Reinvestment Commuter carpark upgrade- Cox Ave Kingswood Commuter carpark upgrade - St Marys Green Innovations Soper Place Revitalisation Emu Plains Employment Precinct TOTAL PROPERTY DEVELOPMENT AND MANAGEMENT Public Space Maintenance (Buildings)	1,253,400 1,000,000 144,453 144,453 90,000 45,225,723 47,858,029	Reserve Grant Reserve Reserve Asset Sales / Reserve		
Property Development and Management Henry Street Penrith Erskine Pk Urban Reinvestment Commuter carpark upgrade - Cox Ave Kingswood Commuter carpark upgrade - St Marys Green Innovations Soper Place Revitalisation Emu Plains Employment Precinct TOTAL PROPERTY DEVELOPMENT AND MANAGEMENT Public Space Maintenance (Buildings) Bus Shelters Program	1,253,400 1,000,000 144,453 144,453 90,000 45,225,723 47,858,029	Reserve Grant Reserve Reserve Asset Sales / Reserve General Revenue		
Property Development and Management Henry Street Penrith Erskine Pk Urban Reinvestment Commuter carpark upgrade- Cox Ave Kingswood Commuter carpark upgrade - St Marys Green Innovations Soper Place Revitalisation Emu Plains Employment Precinct TOTAL PROPERTY DEVELOPMENT AND MANAGEMENT Public Space Maintenance (Buildings) Bus Shelters Program Building Asset Renewal	1,253,400 1,000,000 144,453 144,453 90,000 45,225,723 47,858,029 85,000 5,367,623	Reserve Grant Reserve Reserve Asset Sales / Reserve General Revenue General Revenue / SRV / Res		
Property Development and Management Henry Street Penrith Erskine Pk Urban Reinvestment Commuter carpark upgrade- Cox Ave Kingswood Commuter carpark upgrade - St Marys Green Innovations Soper Place Revitalisation Emu Plains Employment Precinct TOTAL PROPERTY DEVELOPMENT AND MANAGEMENT Public Space Maintenance (Buildings) Bus Shelters Program Building Asset Renewal CCTV Upgrade & Renewal Program	1,253,400 1,000,000 144,453 144,453 90,000 45,225,723 47,858,029 85,000 5,367,623 50,000	Reserve Grant Reserve Reserve Asset Sales / Reserve General Revenue General Revenue / SRV / Res General Revenue		
Property Development and Management Henry Street Penrith Erskine Pk Urban Reinvestment Commuter carpark upgrade- Cox Ave Kingswood Commuter carpark upgrade - St Marys Green Innovations Soper Place Revitalisation Emu Plains Employment Precinct TOTAL PROPERTY DEVELOPMENT AND MANAGEMENT Public Space Maintenance (Buildings) Bus Shelters Program Building Asset Renewal CCTV Upgrade & Renewal Program Parks Asset Renewal	1,253,400 1,000,000 144,453 144,453 90,000 45,225,723 47,858,029 85,000 5,367,623 50,000 768,688	Reserve Grant Reserve Reserve Asset Sales / Reserve General Revenue General Revenue / SRV / Res General Revenue		
Property Development and Management Henry Street Penrith Erskine Pk Urban Reinvestment Commuter carpark upgrade- Cox Ave Kingswood Commuter carpark upgrade - St Marys Green Innovations Soper Place Revitalisation Emu Plains Employment Precinct TOTAL PROPERTY DEVELOPMENT AND MANAGEMENT Public Space Maintenance (Buildings) Bus Shelters Program Building Asset Renewal CCTV Upgrade & Renewal Program Parks Asset Renewal TOTAL PUBLIC SPACE MAINTENANCE (BUILDINGS)	1,253,400 1,000,000 144,453 144,453 90,000 45,225,723 47,858,029 85,000 5,367,623 50,000 768,688	Reserve Grant Reserve Reserve Asset Sales / Reserve General Revenue General Revenue / SRV / Res General Revenue		

CAPITAL PROJECTS					
DESCRIPTION	BUDGET\$	FUNDING SOURCE			
Security and Emergency Services Management					
SES Equipment Priority List	20,000	General Revenue			
TOTAL SECURITY AND EMERGENCY SERVICES MANAGEMENT	20,000				
Social Strategy (CCD)					
Disability Access Improvements	33,530	General Revenue			
TOTAL SOCIAL STRATEGY (CCD)	33,530				
Traffic Management, Parking and Road Safety					
LTC / Urgent Traffic Facilities	89,280	General Revenue			
NSW Bike Plan River Cities Program	265,516	General Revenue			
TOTAL TRAFFIC MANAGEMENT, PARKING AND ROAD SAFETY	354,796				
TOTAL CAPITAL PROJECTS	153,063,817				

OPERATING PROJECTS					
DESCRIPTION	BUDGET\$	FUNDING SOURCE			
Animal Services					
Companion Animals Act Education Program	10,000	General Revenue			
TOTAL ANIMAL SERVICES	10,000				
Children's Services					
CS Repair & Replace Equipment Operating	100,000	Conribution			
TOTAL CHILDREN'S SERVICES	100,00				
City Economy and Marketing					
City Park Communications and Engagement	40,000	Reserve			
Economic Development Memberships and Sponsorships	73,854	General Revenue			
City Economy	256,332	General Revenue			
TOTAL CITY ECONOMY AND MARKETING	370,186				
City Planning					
Externally Commissioned Studies	15,000	General Revenue			
Integrated Local Plan	35,000	General Revenue			
Applications to Amend a DCP	3,331	Reserve			
City Planning Major Projects Resourcing	144,772	Reserve			
Planning and Contributions Projects Resourcing	179,732	Reserve			
VPA Management Software Subscription and Licencing	154,779	Developer Contribution			
TOAL CITY PLANNING	532,614				

OPERATING PROJECTS				
DESCRIPTION	BUDGET\$	FUNDING SOURCE		
City Strategy				
Advocacy Program	25,000	General Revenue		
City Strategy Operational Program	131,634	Reserve		
Western Parkland Councils Alliance	40,000	General Revenue		
Tree Canopy Targets for Penrith LGA	50,000	Grant		
TOTAL CITY STRATEGY	246,634			
Civil Maintenance, Renewal and Construction				
The Driftway - Road Maintenance	66,000	General Revenue / Contribution		
Shared Pathways Maintenance Program	280,000	General Revenue		
Maintenance of GPT Constructions	338,127	Reserve		
TOTAL CIVIL MAINTENANCE, RENEWAL AND CONSTRUCTION	684,127			
Communications				
Corporate Advertising	107,729	General Revenue		
Website Maintenance	50,000	General Revenue		
TOTAL COMMUNICATIONS	157,729			
Community Facilities and Recreation Operations				
Hall Hire - Fee Waiver	3,000	General Revenue		
TOTAL COMMUNITY FACILITIES AND RECREATION OPERATIONS	3,000			
Community Facilities and Recreation Planning				
Western Sydney Academy of Sport	16,702	General Revenue		
Sponsorship of Penrith's NSW Netball Premier League team	15,000	General Revenue		
TOTAL COMMUNITY FACILITIES AND RECREATION PLANNING	31,702			
Community Resilience (Community Safety)				
Community Safety Program	157,111	General Revenue		
TOTAL COMMUNITY RESILIENCE (COMMUNITY SAFETY)	157,111			
Community Resilience (Neighbourhood Renewal)				
Urban Design and Activation	202,328	SRV		
Place Management Resourcing (Pt AREAS)	620,344	General Revenue / SRV		
Neighbourhood Renewal Projects (AREAS)	48,635	SRV		
Magnetic Places	50,000	General Revenue		
The Village Cafe	72,553	Grant		
TOTAL COMMUNITY RESILIENCE (NEIGHBOURHOOD RENEWAL)	993,860			
Corporate Strategy and Performance				
Strategic Research and Planning	40,000	General Revenue		

OPERATING PROJECTS				
DESCRIPTION	BUDGET\$	FUNDING SOURCE		
TOTAL CORPORATE STRATEGY AND PERFORMANCE	40,000			
Customer Experience				
Counter Queuing System	18,246	Reserve		
TOTAL CUSTOMER EXPERIENCE	18,246			
Development Applications				
Local Planning Panel	171,728	Reserve		
TOTAL DEVELOPMENT APPLICATIONS	171,728			
Development Compliance				
Audit Ind Comm & Ag Activities	151,253	Reserve		
TOTAL DEVELOPMENT COMPLIANCE	151,253			
Environment Health (Biodiversity)				
On Site Sewer Management Strategy	293,710	Contribution / Reserve		
Biodiversity Strategy	20,000	Reserve		
Integrated Catchment Management	144,597	Reserve		
Waterways Health Monitoring Program	70,000	Reserve		
TOTAL ENVIRONMENT HEALTH (BIODIVERSITY)	528,307			
Executive Services				
Councillor Professional Training and Development	60,000	Geneal Revenue		
TOTAL EXECUTIVE SERVICES	60,000			
Floodplain and Stormwater Management				
Floodplain Management Resourcing	273,470	Reserve		
Flood Studies SMSC	30,668	Reserve		
Peach Tree and Lower Surveyors Creeks Catchment Floodplain	87,996	Grant / Reserve		
Doonmore Street, Penrith Retarding Basin	60,000	Grant / Reserve		
St Marys Flood Protection Levee Upgrade	141,000	General Revenue / Grant		
Emu Plain Floodplain Risk Management Study and Plan	150,000	Grant / Reserve		
Oxley Park levee - Investigation and Detailed Design	90,000	Grant / Reserve		
TOTAL FLOODPLAIN AND STORMWATER MANAGEMENT	833,134			
Information Technology				
Operational and Support Agreements	1,226,162	Reserve		

OPERATING PROJECTS				
DESCRIPTION	BUDGET\$	FUNDING SOURCE		
TOTAL INFORMATION TECHNOLOGY	1,226,162			
Libraries				
Library Special Purpose Projects - Promotion	19,000	Grant		
Library Resources - Operating	210,000	General Revenue		
Library Digital	5,000	General Revenue		
Library Special Purpose Projects - Technology	17,967	General Revenue		
TOTAL LIBRARIES	251,967	ocheral Neverlae		
TO THE BENAMES	201,007			
People and Culture				
Culture and Change	19,000	Reserve		
TOTAL PEOPLE AND CULTURE	19,000			
Place and Activation				
REAL Festival	684,487	General Revenue / Reserve		
REAL Festival Resourcing	131,077	General Revenue		
REAL Festival COVID related expenditure	44,000	General Revenue		
Relay for Life Sponsorship	3,000	General Revenue		
Australia Day	77,000	General Revenue		
Play in Penrith	340,000	Grant		
TOTAL PLACE AND ACTIVATION	1,279,564			
Property Development and Management				
PD Business Development	126,611	Reserve		
Penrith Paceway - Temp Public Car Park Lease	26,000	Reserve		
Affordable Housing Project	110,054	Reserve		
Community Connections HLBC	25,000	Reserve		
TOTAL PROPERTY DEVELOPMENT AND MANAGEMENT	287,665			
Public Space Maintenance (Cross City)				
Enhanced Public Domain Maintenance (Pt AREAS)	2,862,226	General Revenue / SRV / Res		
Enhanced Public Domain	162,755	General Revenue		
Bushland Management	194,378	General Revenue		
Keeping the Hawkesbury and Nepean Rivers healthy - River Road	19,500	Grant		
TOTAL PUBLIC SPACE MAINTENANCE (CROSS CITY)	3,238,859			
Resilience				
Resilience Programs	29,330	General Revenue		
		-		

OPERATING PROJECTS				
DESCRIPTION	BUDGET \$	FUNDING SOURCE		
TOTAL RESILIENCE	29,330			
Social Strategy (CCD)				
Targeted Early Intervention Programs (TEIP)	58,736	Grant		
Disability Access Improvements Operational	1,470	General Revenue		
Community Health Promotion	6,000	General Revenue		
TOTAL SOCIAL STRATEGY (CCD)	66,206			
Strategic Asset Management Planning				
Adoption of Plans of Management	135,972	Reserve		
TOTAL STRATEGIC ASSET MANAGEMENT PLANNING	135,972			
Sustainability				
Sustainability Programs	32,575	General Revenue		
Louise Petchell Learning for Sustainability Scholarship	5,000	General Revenue		
Compact of Mayors	13,680	General Revenue		
TOTAL SUSTAINABILITY	51,255			
Tourism and International Partnerships				
City Marketing	136,548	General Revenue		
International Relations	88,700	General Revenue		
TOTAL TOURISM AND INTERNATIONAL PARTNERSHIPS	225,248			
Traffic Management, Parking and Road Safety				
Road Safety Project	2,500	General Revenue		
TOTAL TRAFFIC MANAGEMENT, PARKING AND ROAD SAFETY	2,500			
Waste Avoidance and Resource Recovery				
Purchase of Bins after Rollout	103,521	Reserve		
Biodegradable Bags - Purchase & Delivery	1,110,087	Reserve		
E - Waste	150,000	Reserve		
Waste Strategy & Contract Development	50,000	Reserve		
Hard Waste Assessment	238,876	Reserve		
Chemical Clean Out	20,000	Reserve		
Kitchen Caddies	5,000	Reserve		
Christmas Services	30,000	Reserve		
Supplementary Services	45,000	Reserve		
TOTAL WASTE AVOIDANCE AND RESOURCE RECOVERY	1,752,484			
TOTAL OPERATING PROJECTS	13,655,843			

SCHEDULE 1 DETAILED PROGRAM OF WORKS

	ROADS TO RECOVERY PROGRAM FOR 2022-23						
STREET	LOCATION	SUBURB		LENGTH (M)	cost (\$)		
North Ward							
-	-	_		-	n/a		
			TOTAL	-	-		
East Ward							
Swallow Drive	Taurus Street to Pegasus Street	Erskine Park		350	327,000		
Colorado Drive	Crossing to Explorers Way	St Clair		565	520,275		
		,	TOTAL	915	847,275		
South Ward							
Bringelly Road	Second Avenue to Orth Street	Kingswood		190	325,000		
Littlefield's Road	400 east of Farm Road to 800 metres east of Farm Road	Mulgoa		450	350,000		
			TOTAL	640	675,000		
	TOTAL ROADS	S TO RECOVERY P	ROGRAM	1,555	1,522,275		



STREET	LOCATION	SUBURB	LENGTH (M)	cost(\$)
			()	()
North Ward				
Trinity Drive	Carlyle Road to Dunheved Road	Cambridge Gardens	375	275,000
Summercrop Place	Oakland Parade to Dead End	Werrington Downs	245	100,000
Seaton Crescent	Borrowdale Way to Pendock Road	Cranebrook	337	194,000
Ulpha Place	Sherringham Road to End	Cranebrook	71	42,000
Blackman Court	Singleton Road to Cul-de-sac	Werrington County	100	54,000
Boyd Place	Singleton Road to Cul-de-sac	Werrington County	64	33,000
		TOTAL	1,192	698,000
East Ward				
Desborough Road	159 Desborough Road to Marsden Road	Colyton	355	343,000
Francis Street	Hewitt Street to End	Colyton	331	158,000
Goldie Place	Francis Street to Cul-de-sac	Colyton	45	22,000
Blackbird Place	Whistler Crescent to Cul-de-sac	Erskine Park	125	82,000
Coot Place	Whistler Crescent to Cul-de-sac	Erskine Park	104	41,000
Kookaburra Place	Second Avenue to Peppermint Cres	Erskine Park	200	67,000
Vela Place	Weaver Street to Cul-de-sac	Erskine Park	47	15,000
Wagtail Place	Whistler Crescent to Cul-de-sac	Erskine Park	76	19,000
Whistler Crescent	Warbler Street to Fantail Crescent	Erskine Park	670	268,000
Zodiac Place	Whistler Crescent to Cul-de-sac	Erskine Park	35	24,000
Eurabbie Glade	Blackwell Avenue to Grevillea Drive	St Clair	75	10,000
Grevillea Drive	Nepunyah Way to Cul-de-sac	St Clair	360	107,000
Hibiscus Circuit	Grevillea Drive to Cul-de-sac	St Clair	150	68,000
Mimosa Close	Grevillea Drive to Cul-de-sac	St Clair	150	54,000
Moonah Crescent	Grevillea Drive to Cul-de-sac	St Clair	110	29,000
Napunyah Way	Eucumbene Place to McIntyre Avenue	St Clair	215	67,000
West Lane	Charles Hackett Drive to Carson Lane	St Marys	360	196,000
		TOTAL	3,408	1,570,000
South Ward				
Huntingdale Drive	St Andrews Drive to Pinehurst Avenue	Glenmore Park	420	140,000
Sir John Jamison	Stein Place to Willmott Avenue	Glenmore Park	430	127,863
Circuit	-	-		
Thurwood Avenue	Iken Road to Henderson Avenue	Jamisontown	340	200,000
Birmingham Road	York Road to Maxwell Street	South Penrith	315	268,000
Manning Street	#28 to Second Avenue	Kingswood	245	275,000
		TOTAL	1,750	1,010,863
	City C	entre Rejuvenation Works		50,904

STREET	LOCATION	SUBURB	LENGTH (M)	COST (\$
North Ward				
Government Road	Sixth Road to St Marys Road	Berkshire Park	641	137,000
Isaac Smith Road	West Wilchard Road to End	Castlereagh	400	151,000
Carrington Road	Continue from last year to Howell Rd	Londonderry	870	200,000
Nutt Road	Smeeton Road to Boscobel Road	Londonderry	1,350	250,000
Castlereagh Road	House # 497 to House # 539	Castlereagh	400	156,000
		тот	AL 3,661	894,000
East Ward				
Capitol Hill Drive	Appian Way Roundabout to #185	Mt Vernon	400	219,000
Crassey Road	Mt Vernon Road to Cul-de-sac	Mt Vernon	260	54,000
Mt Vernon Road	Mamre road to #278	Mt Vernon	800	240,000
Wentworth Road	Carolyn Chase to Cross Road	Orchard Hill	275	250,000
		тот	AL 1,735	763,000
Savitle Marial				
south wara				
	Previous Work to 300m north	Mulgoa	400	59,500
South Ward Fairlight Road	Previous Work to 300m north	Mulgoa TOT		59,500 59,500
		тот	AL 400	59,500
	Previous Work to 300m north TOTAL RURAL ROAD RESEALIN	тот	AL 400	59,500
Fairlight Road		TOT	AM 5,796	59,500
Fairlight Road	TOTAL RURAL ROAD RESEALIN	TOT	AM 5,796	
Fairlight Road RI STREET	TOTAL RURAL ROAD RESEALIN	TOT IG/RESHEETING PROGRA IN PROGRAM FO	AL 400 AM 5,796 OR 2022-23	59,500 1,716,500
Fairlight Road	TOTAL RURAL ROAD RESEALIN	TOT IG/RESHEETING PROGRA IN PROGRAM FO	AL 400 AM 5,796 OR 2022-23	59,500 1,716,500
Fairlight Road R STREET North Ward Gavin Road	TOTAL RURAL ROAD RESEALIN URAL ROAD RECONSTRUCTIO LOCATION	TOT IG/RESHEETING PROGRA ON PROGRAM FO SUBURB	AM 5,796 OR 2022-23 LENGTH (M)	59,500 1,716,500 COST (\$
Fairlight Road R STREET North Ward Gavin Road	TOTAL RURAL ROAD RESEALING URAL ROAD RECONSTRUCTION LOCATION LIllandilo Road to Barnes Road Terrybrook Road to 400m west of	TOT IG/RESHEETING PROGRA IN PROGRAM FO SUBURB Llandilo	AL 400 5,796 PR 2022-23 LENGTH (M) 608 400	59,500 1,716,500 COST (\$ 325,000 463,926
Fairlight Road Ri STREET	TOTAL RURAL ROAD RESEALING URAL ROAD RECONSTRUCTION LOCATION LIllandilo Road to Barnes Road Terrybrook Road to 400m west of	TOT IG/RESHEETING PROGRA IN PROGRAM FO SUBURB Llandilo Llandilo	AL 400 5,796 OR 2022-23 LENGTH (M) 608 400	59,500 1,716,500 COST (\$
RI STREET North Ward Gavin Road Ninth Avenue	TOTAL RURAL ROAD RESEALING URAL ROAD RECONSTRUCTION LOCATION LIllandilo Road to Barnes Road Terrybrook Road to 400m west of	TOT IG/RESHEETING PROGRA IN PROGRAM FO SUBURB Llandilo Llandilo	AL 400 5,796 OR 2022-23 LENGTH (M) 608 400	59,500 1,716,500 COST (\$ 325,000 463,926
RISTREET North Ward Gavin Road Ninth Avenue	TOTAL RURAL ROAD RESEALIN URAL ROAD RECONSTRUCTIO LOCATION Lllandilo Road to Barnes Road Terrybrook Road to 400m west of Terrybrook Road	TOT IG/RESHEETING PROGRA ON PROGRAM FO SUBURB Llandilo Llandilo TOT	AM 5,796 OR 2022-23 LENGTH (M) 608 400 AM 1,008	59,500 1,716,500 COST (\$ 325,000 463,926
RISTREET North Ward Gavin Road Ninth Avenue	TOTAL RURAL ROAD RESEALIN URAL ROAD RECONSTRUCTIO LOCATION Lllandilo Road to Barnes Road Terrybrook Road to 400m west of Terrybrook Road	TOT IG/RESHEETING PROGRA IN PROGRAM FO SUBURB Llandilo Llandilo Luddenham	AM 5,796 OR 2022-23 LENGTH (M) 608 400 AM 1,008	59,500 1,716,500 COST (\$ 325,000 463,926 788,926
RISTREET North Ward Gavin Road Ninth Avenue East Ward Gate Road	TOTAL RURAL ROAD RESEALIN URAL ROAD RECONSTRUCTIO LOCATION Lllandilo Road to Barnes Road Terrybrook Road to 400m west of Terrybrook Road	TOT IG/RESHEETING PROGRA IN PROGRAM FO SUBURB Llandilo Llandilo Luddenham	AM 5,796 OR 2022-23 LENGTH (M) 608 400 AM 1,008	59,500 1,716,500 COST (\$ 325,000 463,926 788,926

URE	BAN ROAD RECONSTRUCTIO	N PROGRAM FOR	2022-23	
STREET	LOCATION	SUBURB	LENGTH (M)	cost (\$)
North Ward				
Laycock Street	Borrowdale Way to Sherringham Road	Cranebrook	522	465,000
		TOTAL	522	465,000
East Ward				
Coonawarra Drive	Arndell Park Drive to Erskine Park Road	St Clair	210	191,000
		TOTAL	210	191,000
South Ward				
Jamison Road	Fragar Road to Penrose Crescent	South Penrith	415	600,000
		TOTAL	415	600,000
	TOTAL URBAN ROAD RECO	ONSTRUCTION PROGRAM	1,147	1,256,000
	FOOTPATH DELIVERY PRO	GRAM FOR 2022-	23	
STREET	LOCATION	SUBURB	LENGTH (M)	cost (\$)
North Ward	LOCATION	SUBURB	LENGTH (M)	COST(\$)
	Oxford Street to Eaton Road (western side)	SUBURB Cambridge Park	LENGTH (M) 350	COST (\$) 5,000
North Ward				
North Ward College Street Glebe Place	Oxford Street to Eaton Road (western side)	Cambridge Park	350	5,000
North Ward College Street Glebe Place (west of Parker Street)	Oxford Street to Eaton Road (western side) Parker Street to existing Shaw Street to existing footpath near	Cambridge Park Penrith	350 20	5,000 4,000
North Ward College Street Glebe Place (west of Parker Street)	Oxford Street to Eaton Road (western side) Parker Street to existing Shaw Street to existing footpath near	Cambridge Park Penrith Werrington	350 20 340	5,000 4,000 63,000
North Ward College Street Glebe Place (west of Parker Street) Victoria Street	Oxford Street to Eaton Road (western side) Parker Street to existing Shaw Street to existing footpath near	Cambridge Park Penrith Werrington	350 20 340	5,000 4,000 63,000
North Ward College Street Glebe Place (west of Parker Street) Victoria Street	Oxford Street to Eaton Road (western side) Parker Street to existing Shaw Street to existing footpath near	Cambridge Park Penrith Werrington	350 20 340	5,000 4,000 63,000
North Ward College Street Glebe Place (west of Parker Street) Victoria Street	Oxford Street to Eaton Road (western side) Parker Street to existing Shaw Street to existing footpath near	Cambridge Park Penrith Werrington TOTAL	350 20 340	5,000 4,000 63,000 132,000
North Ward College Street Glebe Place (west of Parker Street) Victoria Street East Ward -	Oxford Street to Eaton Road (western side) Parker Street to existing Shaw Street to existing footpath near	Cambridge Park Penrith Werrington TOTAL	350 20 340	5,000 4,000 63,000 132,000
North Ward College Street Glebe Place (west of Parker Street) Victoria Street East Ward - South Ward	Oxford Street to Eaton Road (western side) Parker Street to existing Shaw Street to existing footpath near College Street - Dog Park entrance to Racecourse	Cambridge Park Penrith Werrington TOTAL -	350 20 340 710	5,000 4,000 63,000 132,000

STREET	Loc	ATION		SUBURB	AREA (SQM)	COST (\$
North War	d					
The Northerr	Road Sherri	ngham Road to Andre	ws Road	Cranebrook	1415	198,000
				TOTAL	1,415	198,000
East Ward	,					
-	_			TOTAL	-	0
South War	.d					
Snowden Str (through Res	reet Mulgo	oa Road to Cobb Ave	nue	Jamisontown	600	46,000
				TOTAL	600	46,000
		Sweeping /re	e-linemarkinç	g of existing shared paths		36,000
			TOTAL FOOT	PATH DELIVERY PROGRAM	2,015	280,000
	DRAINA	CE AND VEDR	s. Cutte	R PROGRAM FOR 2	0022-23	
	T DRAINA	OL AND KERD	Q OOTIL	DESCRIPTION	COST	
STREET	SUBURB	LOCATION	ТҮРЕ	OF WORK	(\$)	PRIORIT
North War	d					
Third Road	Berkshire Park	No 67 to No 51 Third Road	Swale	Swale Drain and 5 drive crossings to send water the easement drain at N Third Rd	to	1
Galvin Street	Llandilo	478 Llandilo Road and 14-22 Galvin Road swale drains	Drainage	Create Swale on Northe side from 478 Llandilo Redriveway to culvert at T-junction. Create swale both sides of road from 12 to 28 Galvin Rd to ma better drainage to culve the 90 degree bend.	d es on no ke	1
Richmond Road	Berkshire Park	738 Richmond Road	Drainage	Clear swale drain turnin 90 degrees across 738 Richmond that runs ber shell, Caltex filling statio up to the natural creek	ind	1
Lakeside	Jordan	116 Lakeside	Dam	Jordan Springs Village E	20,000	1
	Springs	Parade		T	OTAL 300,000	
rarade						
Parade East Ward Levee	St Marys	St Marys levee - various locations	Levee	St Marys Levee investigo Grant - matching funds (one third)		1

South Ward Sweetwater Grove - table drains - table					DESCRIPTION	COST	
Grove - table drains road to the stormwater pit - may be a subsoil drain to dry out stagnant water after rain/garden watering. Wentworth Road Orchard Hills End of existing K&G and roundabout Exception Road roundabout (where existing K&G ends) to Corolyn Chase intersection. Woodlands Glenmore Park Crescent and Coricle Street Corrugated iron pipes with Concrete pipes Gymea Place Place Replace 30m of bad condition pipe line through property. Woodriff Penrith 34 Woodriff Street & Upgrade drainage inlet pits near Tindale Street near Tindale Street near Tindale Street near Tindale Street and Kukundi Drive Raik Rundi R	STREET	SUBURB	LOCATION	ТҮРЕ		(\$)	PRIORI
Grove - table drains	South Ward	k					
K&G at Cross Road roundabout R&G ends to Carolyn Chase Road roundabout Reference Road roundabout Reference Resisting R&G ends to Carolyn Chase Replace 1500 mm 200,000 1	Sweetwater Grove	Orchard Hills	Grove - table	Drainage	road to the stormwater pit - may be a subsoil drain to dry out stagnant water after	30,000	1
Park Crescent and Oriole Street Conrugated iron pipes with Concrete pipes		Orchard Hills	K&G at Cross	K&G	Wentworth Rd from Cross Rd roundabout (where existing K&G ends) to Carolyn Chase	100,000	1
Prace Condition pipe line through property.			Crescent and	Drainage	Corrugated iron pipes with	200,000	1
Alston Street Alston Street Bernard	Gymea Place	Jamisontown	1 Gymea Place		condition pipe line through	60,000	1
Park Alston Street and Kukundi Drive of the dam and Drainage issues cutting footpath access. Glenmore Park Park Park Park Park Park Park Park		Penrith			near Tindale St - 3-4 pits	60,000	1
Parkway Park roundabout at Glenmore Parkway and Floribunda Ave TOTAL 490,000 All Wards Various Various Various Drainage Annual desilting/vegetation control/regrading (using spider) and reinstating neglected assets Various Various Various Drainage High Flows through swale/driveways.	Alston Street		Alston Street and	Dam	internal and external slopes of the dam and Drainage issues cutting footpath	20,000	1
Various Various Various K&G Correct depression on road and adjust K&G to drain water to downstream pit Various Various Drainage Annual desilting/vegetation control/regrading (using spider) and reinstating neglected assets 50,000 1 Various Various Drainage High Flows through swale/driveways. 56,000 1			roundabout at Glenmore Parkway and	Dam	internal and external slopes of the dam and desilting the	20,000	1
Various Various K&G Correct depression on road and adjust K&G to drain water to downstream pit 60,000 1 Various Various Drainage Annual desilting/vegetation control/regrading (using spider) and reinstating neglected assets 50,000 1 Various Various Drainage High Flows through swale/driveways. 56,000 1					TOTAL	490,000	
Various Various Various Drainage control/regrading (using spider) and reinstating neglected assets Annual desilting/vegetation control/regrading (using spider) and reinstating neglected assets Various Various Drainage High Flows through swale/driveways. 56,000 1	All Wards						
control/regrading (using spider) and reinstating neglected assets Various Various Drainage High Flows through swale/ 56,000 1 driveways.	Various	Various	Various	K&G	and adjust K&G to drain	60,000	1
driveways.	Various	Various	Various	Drainage	control/regrading (using spider) and reinstating	50,000	1
	Various	Various	Various	Drainage	_	56,000	1
					·	166,000	

	BUILDING ASSET	RENEWAL P	PROGRAM 2022-23	
CATEGORY	PROJECT	SUBURB	DESCRIPTION	cost (\$)
Amenities	Andrews Road Baseball	Penrith	Renewal work	200,000
Amenities	Cook Park Amenity Building & Grandstand Upgrade	St Marys	Expansion and renewal work	1,500,000
Amenities	Dukes Oval Amenities Upgrade	Emu Plains	High-risk work	200,000
Amenities	Hickeys Lane Amenities Renewal*	Penrith	Expansion and renewal work	667,000
Amenities	Kingsway North Amenity Building	Werrington	Expansion and renewal work	850,000
Amenities	Tench Reserve Public Toilets - Building A	Jamisontown	Renewal work	137,977
Child Care Centre	Yoorami B&A	Werrington	Renewal work	50,000
Community Building	Coowarra Cottage NHC	St Clair	High-risk work	40,000
Community Building	Joan Sutherland Performing Arts Centre	Penrith	Renewal work	222,602
Community Building	Penrith Regional Gallery	Penrith	Renewal work	240,000
Community Building	St Marys Hall Network Upgrades	St Marys	Expansion and renewal work	1,387,494
Community Building	Uni 3rd Age (School of Arts)	Penrith	Expansion and renewal work	139,550
Council Hall	Berkshire Park Hall	Berkshire Park	Renewal work	120,000
Council Hall	Erskine Park Community Hall	Erskine Park	High-risk work	40,000
Council Hall	Harold Corr Hall	Werrington	High-risk work	40,000
Amenities	Blair Oval Amenities Renewal	St Marys	High-risk and end of life asset replacement works. 2021-22 revoted work	200,000
			TOTAL	6,034,623

^{*}Budget is included under a separate capital project "Hickeys Lane Amenities Renewal" in the Capital Projects section.

PARKS ASSET RENEWAL PROGRAM 2022-23							
PROJECT TITLE	ASSET CATEGORY	LOCATION	cost (\$)				
Mayoral Challenge*	Playground	Cranebrook	80,000				
Ridgeview Crescent	Playground	Erskine Park	108,357				
Glengarry Drive	Playground	Glenmore Park	100,000				
Explorers Way	Playground	St Clair	120,000				
Andromeda (Kurwan Reserve - Goldmark)	Playground	Cranebrook	120,000				
Jim Anderson Reserve	Playground	Werrington Downs	120,000				
Allsop & Patterson	Playground	Cambridge Park	175,000				
Various	Synthetic Cricket Wicket	Various	25,331				
		TOTAL	848,688				

^{*}Parks Asset Renewal program Contribution towards Mayoral Challenge Project; budget is included under a separate project "Mayoral Youth Challenge" in the Capital Project section.

Glossary

Action(s): A resourced critical project or action that will be completed in a 1-2 year timeframe. Actions form part of the annual Operational Plan.

Ad valorem: The method of calculating the amount payable by multiplying the value of land by a rate in the dollar.

AREAS: Asset Renewal and Established Areas Strategy (AREAS).

Capital Budget: Council's planned expenditure on purchase, sale or construction of items that will provide benefits in future years.

Capital Projects: A project that helps maintain or improve a civil asset, often called infrastructure.

Capital Works Program: Council's adopted program for the provision of capital projects.

CBD: The Central Business District (CBD) is the commercial centre of an urban area. It contains the main shops, offices and financial institutions.

CCC: A Child Care Centre (CCC) provide regular full-time or part-time child care in places specially built or adapted for child care.

Civil Assets: Includes roads, drainage systems, bridges, traffic facilities, footpaths, cycleways, signs and street furniture.

Community Strategic Plan: Identifies the long-term aspirations our community want to see delivered in the City over the next 20 years. As the 'big picture' plan for the City, the Community Strategic Plan identifies some outcomes that are beyond Council's responsibilities. The Community Strategic Plan recognises that others in our community (individuals, businesses, governments and agencies) also contribute to future outcomes.

Community Outcomes: The community outcomes are high level objectives or aspirations of the community for the future of our City - the things that define more specifically what the long-term vision for our City will look like. The outcomes are established by the community, through community engagement and feedback on their aspirations for the future of the City.

Community Engagement Strategy:

The Community Engagement Strategy outlines how Council plans to and maintains regular engagement and discussions with its community and partners.

DA: A Development Application (DA) is a formal application submitted to Council for permission to carry out a new development.

DCP: A Development Control Plan (DCP) provides detailed planning and design guidelines to support the planning controls in the LEP.

Delivery Program: Council's work program over 4 years. The Delivery Program sets out clear priorities and ongoing principal activities Council will undertake within its responsibilities and capacity, towards achieving the community outcomes in the Community Strategic Plan.

DIAP: The Disability Inclusion Action Plan (DIAP) identifies strategies and actions to help make Penrith more accessible and inclusive as required by the Disability Inclusion Act 2014 (NSW).

EEO: Equal Employment Opportunity (EEO) is the principle that everyone should have equal access to employment opportunities based on merit.

Function: A team within a Department that undertakes a particular set of activities. Departments may have one or more Functions.

Integrated Planning and Reporting Legislation and Framework

(IP&R): The IPR framework for Local Government was introduced in 2009 as an amendment to the Local Government Act 1993. These reforms replace the former Management Plan and Social Plan with an integrated framework. The IPR framework consists of a hierarchy of documents including a longterm Community Strategic Plan, a Community Engagement Strategy, a Resource Strategy, a Delivery Program, and an Operational Plan for each elected Council term. The IPR framework was developed to assist Councils to improve their long term community, financial and asset planning.

LEP: Local Environmental Plans (LEPs) guide planning decisions for local government areas through zoning and development controls. They provide a local framework for the way land can be developed and

LSPS: The Local Strategic Planning Statement (LSPS) sets out the 20vear vision for land use in Penrith Local Government Area (LGA). The LSPS recognises the special characteristics which contribute to Penrith's local identity and how growth and change will be managed in the future.

LTFP: The Long-Term Financial Plan (LTFP) is a long-term financial plan is to express in financial terms the activities that Council proposes to undertake over the medium to longer term to help guide Council's future actions depending on the longer-term revenue and expenditure proposals.

WH&S: Work Health and Safety (WHS) involves the management of risks to the health and safety of everyone in your workplace.

Operating Budget: A record of annual transactions that are not Capital (see Capital Budget).

Operating Projects: Projects which involve expenditure on services or programs of a non-capital nature.

Operational Plan: Council's annual plan which outlines specific actions, tasks or projects to be undertaken. It includes Council's annual budget

Performance Measures or

Indicators: The assessment methods to determine the effectiveness of the service and activities detailed in the Delivery Program.

Principal Activity: An activity which fulfills a primary function or service that Council delivers or provides. They generally account for more than 20% of a Function's resources delivered over the 4 years of the Delivery Program.

Resource Strategy: Outlines Council's capacity to manage assets and deliver services over the next ten vears. The Resource Strategy includes three key elements- a Workforce Plan, an Asset Management Plan, and a long term Financial Plan. To prepare the Resource Strategy, Council determines its capacity and how to effectively manage its finances, the sustainability of its workforce, and the overall cost of its community assets

Restricted Assets (Reserves): Cash and investments that may only be spent on the purpose for which the money was received.

RPAP: The Resilient Penrith Action Plan (RPAP) aims to build awareness and preparedness and enhance the capability of Council and the community to adapt and improve resilience to risks, shocks and stresses. It aims to enhance our capacity to work together in becoming a more resilient city and community.

Section 7.11: The section of the Environmental Planning & Assessment Act which allows Council to require developers to contribute to the cost of community facilities, (formerly section 94).

Section 7.11 Plan: The formal plan whereby Council collects contributions under section 7.11, (formerly section 94).

Stakeholders: Individuals, groups and organisations who have an interest in Council's operations.

Strategies: Strategies are the responses outlining how we will achieve the community outcomes in the Community Strategic Plan. Each community outcome must be accompanied by a list of strategies that respond and will be implemented to achieve each community outcome.

Untied Income: Money received by Council that is not required to be spent on any particular program.



INTERPRETING ASSISTANCE

ENGLISH If you do not understand this, please contact the Telephone Interpreting

Service on 131 450 and ask them to contact Penrith City Council on your behalf on (02) 4732 7777. Or come to the Council offices and ask for an

interpreter.

إذا لم يكن بامكانك قراءة النص أعلاه. الرجاء الاتصال بخدمات الترجمة الفورية الهاتفية (TIS)

على الرقم 450 131 والطلب منهم الاتصال بدورهم بمجلس مدينة بنريث نيابة عنك على الرقم 7777 4732 (02) . أو يمكنك الحضور إلى المجلس وطلب ترتيب مترجم فورى لك .

CHINESE 如果您无法阅读这些文字,请致电 131 450 联系电话传译服务中心,请他

们代您拨打 (02) 4732 7777 联系 Penrith 市议会。您也可以亲自到市议会来

并要求获得口译服务。

GREEK Αν δεν μπορείτε να το διαβάσετε αυτό, τηλεφωνήστε στην Τηλεφωνική

Υπηρεσία Διερμηνέων στο 131 450 και ζητήστε τους να επικοινωνήσουν με το Δήμο Penrith (Penrith City Council) για λογαριασμό σας στον αριθμό

(02) 4732 7777, ή ελάτε στη Δημαρχία και ζητήστε διερμηνέα.

HINDI यदि आप इसे नहीं पढ़ पाते हैं, तो कृपया 131 450 पर टेलीफोन दुभाषिया सेवा से संपर्क करें और उनसे कहें कि वे आपकी ओर से पेनरिथ सिटी काउंसिल से

से सपर्क करें और उनसे कहें को वे आपकी ओर से पेनरिथ सिटी काउसिले से (02) 4732 7777 पर संपर्क करें. या आप काउंसिल आएँ और एक दुभाषियें की

माँग करें.

ITALIAN Se non riuscite a leggere questo, contattate il servizio telefonico di inter-

pretariato al numero 131 450 e chiedetegli di contattare da parte vostra il comune di Penrith City al numero (02) 4732 7777 oppure venite in comune

e richiedete un interprete.

MALTESE Jekk ma tistax taqra dan, jekk jogħġbok, ikkuntattja lit-Telephone Interpret-

ing Service fuq 131 450 u itlobhom biex jikkuntattjaw Penrith City Council

f'ismek fuq (02) 4732 7777. Jew ejja I-Kunsill u itlob għal interpretu.

اگر نمی توانید این مطلب را بخوانید، لطفاً به خدمات ترجمه تلفنی به شماره 131 450 زنگ

بزنید و از آنان بخواهید با شورای شهر پنریث Penrith City Council به شمار

ه 7777 4732 (02) از جانب شما تماس بگیرند. یا اینکه به شهرداری Council آمده و

مترجم بخواهيد.

SINGHALESE ඔබට මෙය කියවීමට නොහැකි නම්, කරුණාකර දුරකථන අංක 131 450 ඔස්සේ දුරකථන පරිවර්තන ය

ස්වාව (Telephone Interpreting Service) අමතා ඔබ වෙනුවෙන් දුරකථන අංක (02) 4732 7777 අමතා පෙන්රිත් නගර සභාව (Penrith City Council) හා සම්බන්ධ කර දෙන ලෙස ඉල්ලා

සිටින්න. නැතිනම් නගර සභාව වෙත පැමිණ භාෂා පරිවර්තකයකු ලබා දෙන ලෙස ඉල්ලා සිටින්න.

TAMIL இதை உங்களால் வாசிக்க இயலவில்லை என்றால், தொலைபேசி

உரைபெயா்ப்பு சேவை வய 131 450 எனும் இலக்கத்தில் அழைத்து பென்ரித் நகரவையுடன் (02) 4732 7777 எனும் இலக்கத்தில் உங்கள் சாா்பாக தொடா்பு கொள்ளுமாறு கேளுங்கள். அல்லது நகரவைக்கு விஜயம் செய்து

உரைபெயர்ப்பாளர் ஒருவர் வேண்டுமெனக் கேளுங்கள்.

VIETNAMESE Nếu quý vị không thể đọc được thông tin này, xin liên lạc Dịch Vụ Thông Dịch Qua Điện Thoại ở số 131 450 và yêu cầu họ thay mặt quý vị liên lạc

Dịch Qua Điện Thoại ở số 131 450 và yêu câu họ thay mặt quý vị liên lại với Hội Đồng Thành Phố Penrith ở số (02) 4732 7777. Hoặc hãy tới Hội

Đồng và yêu cầu có thông dịch viên.

GET A COPY OR PROVIDE FEEDBACK

Email: corporate.planning@penrith.city

Post: Attn Corporate Planning Penrith Council

PO Box 60 Penrith 2751

PENRITH CITY COUNCIL

Phone: 02 4732 7777
Email: council@penrith.city

