

# PENRITH CITY COUNCIL



## **LEGEND**

Flood Planning Area

#### Notes:

Water depths less than 0.15m not displayed. Aerial photograph date: 2014.

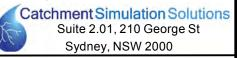
Innundation across this area not mapped. Please refer to "Updated South Creek Flood Study" - (Worley Parsons, 2015)



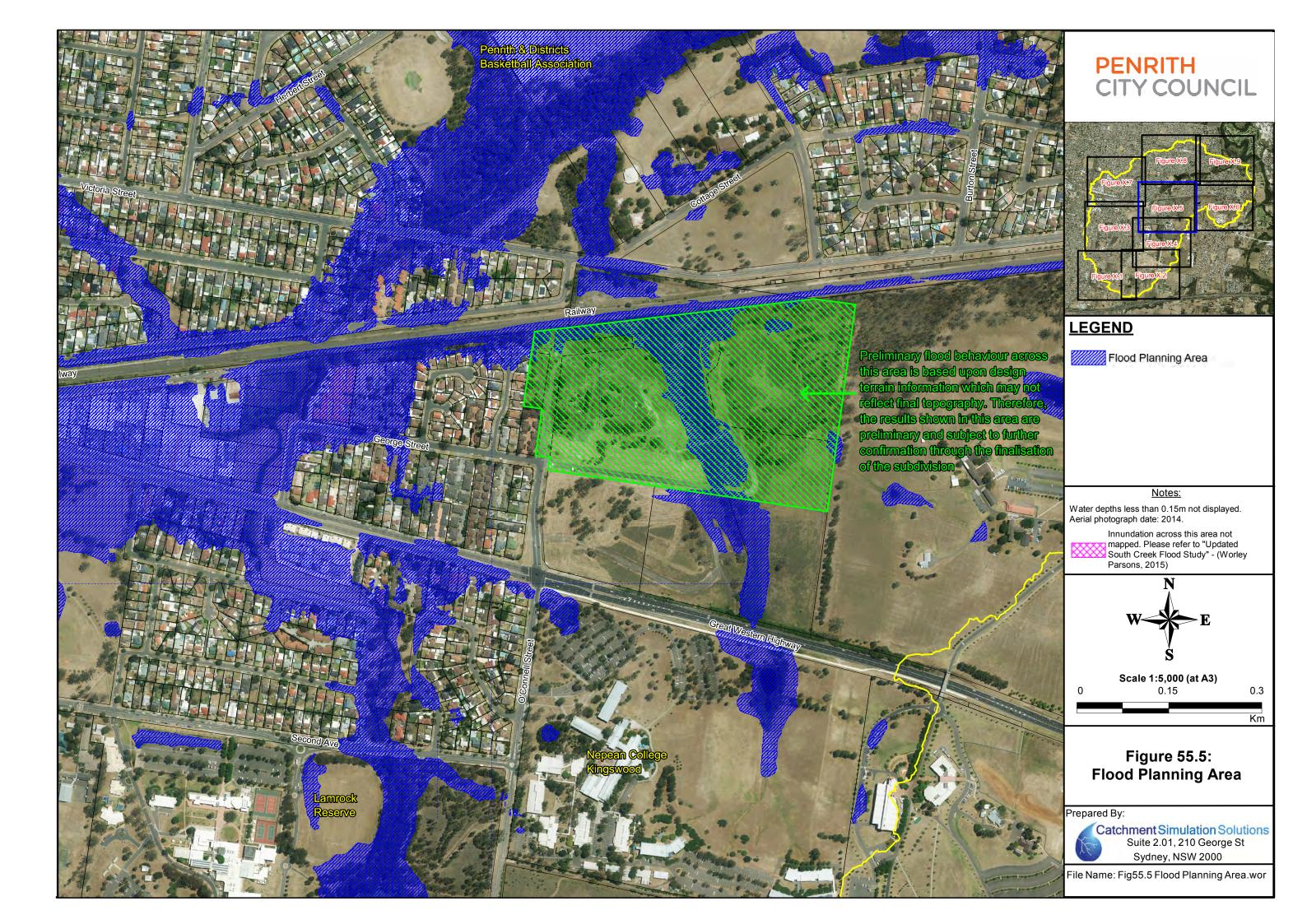
Scale 1:5,000 (at A3) 0.15

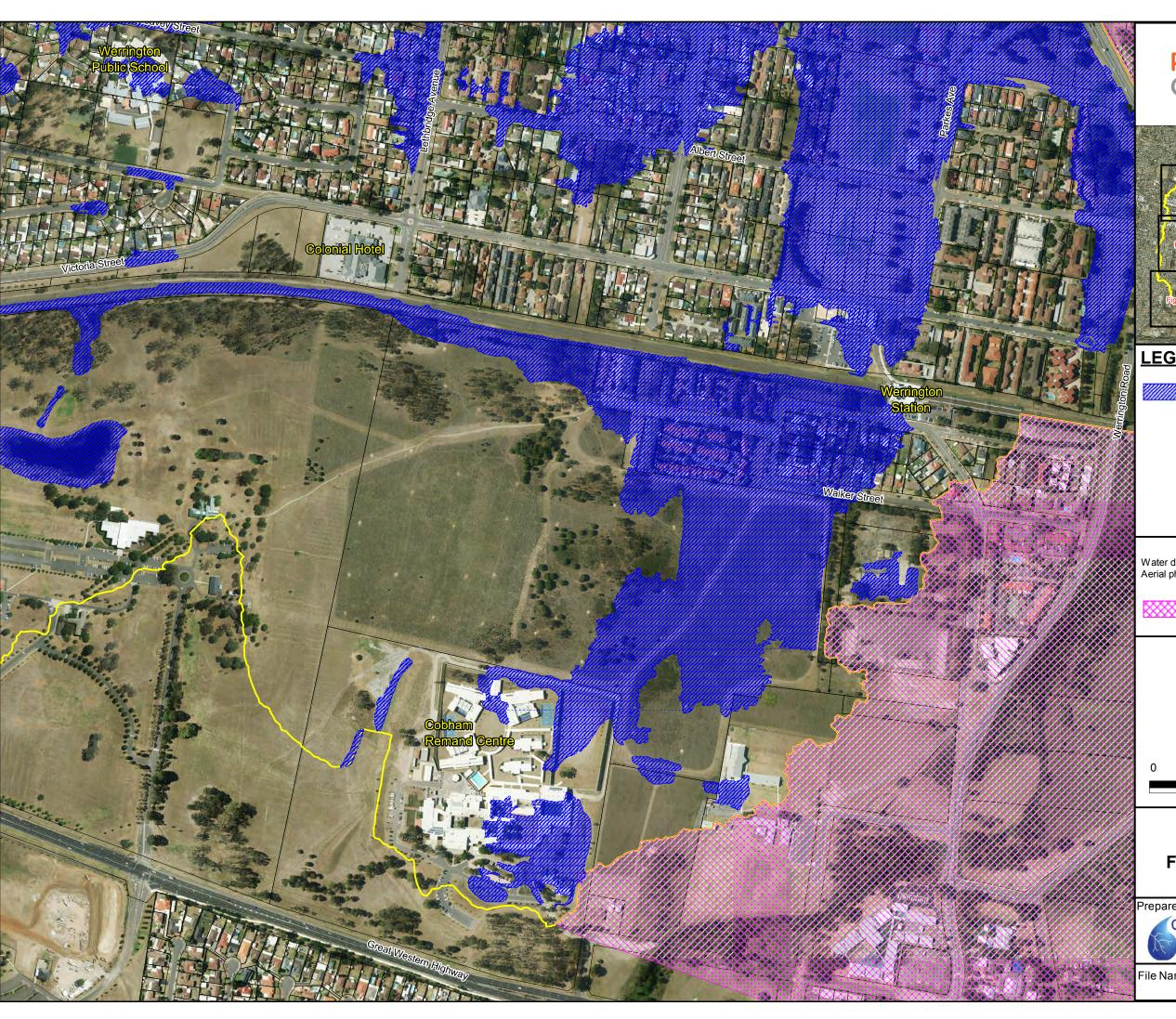
0.3

# **Figure 55.4:** Flood Planning Area



File Name: Fig55.4 Flood Planning Area.wor





# **PENRITH** CITY COUNCIL



## **LEGEND**

Flood Planning Area

#### Notes:

Water depths less than 0.15m not displayed. Aerial photograph date: 2014.

Innundation across this area not mapped. Please refer to "Updated South Creek Flood Study" - (Worley Parsons, 2015)

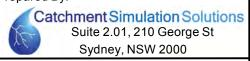


Scale 1:5,000 (at A3) 0.15

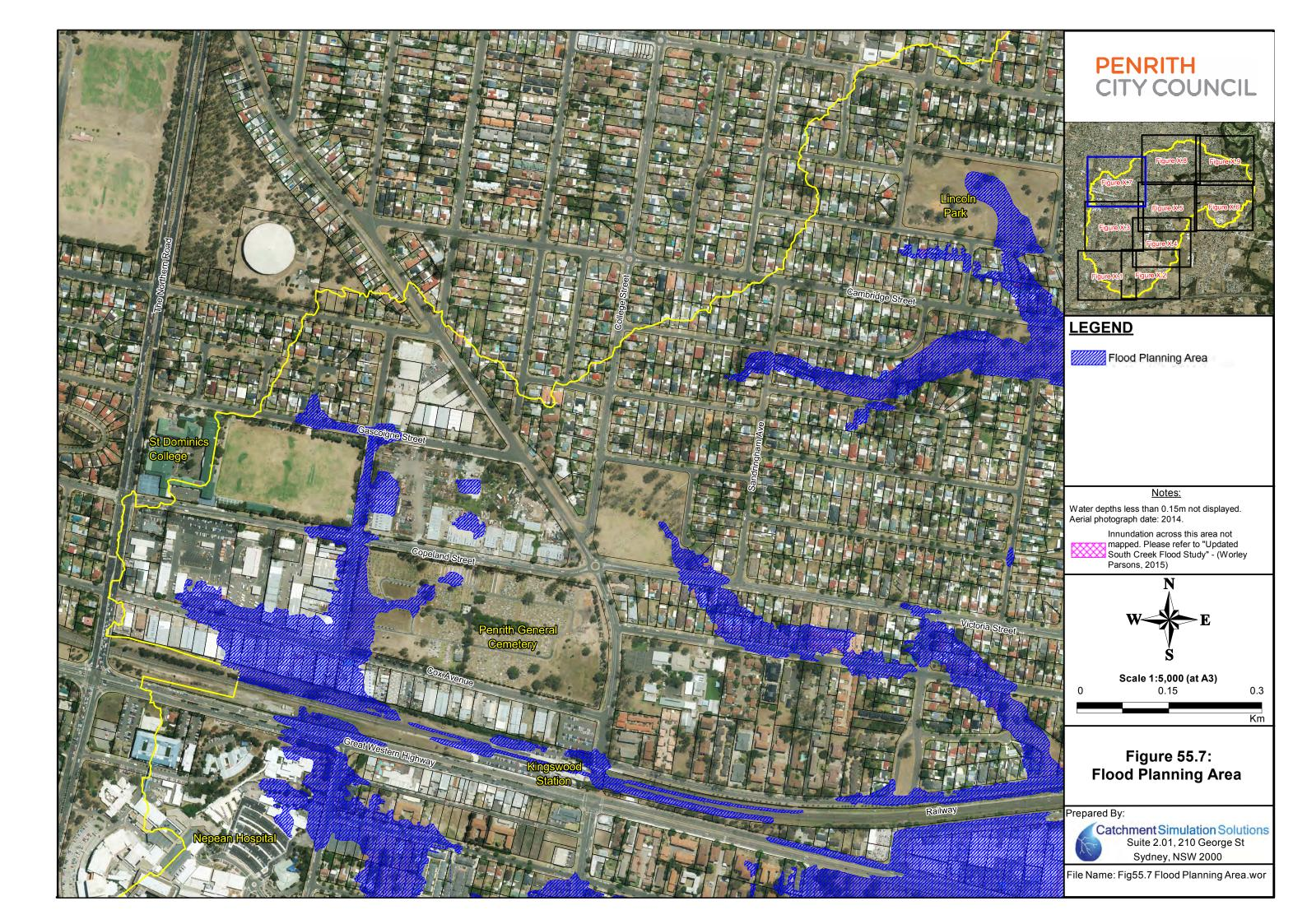
0.3

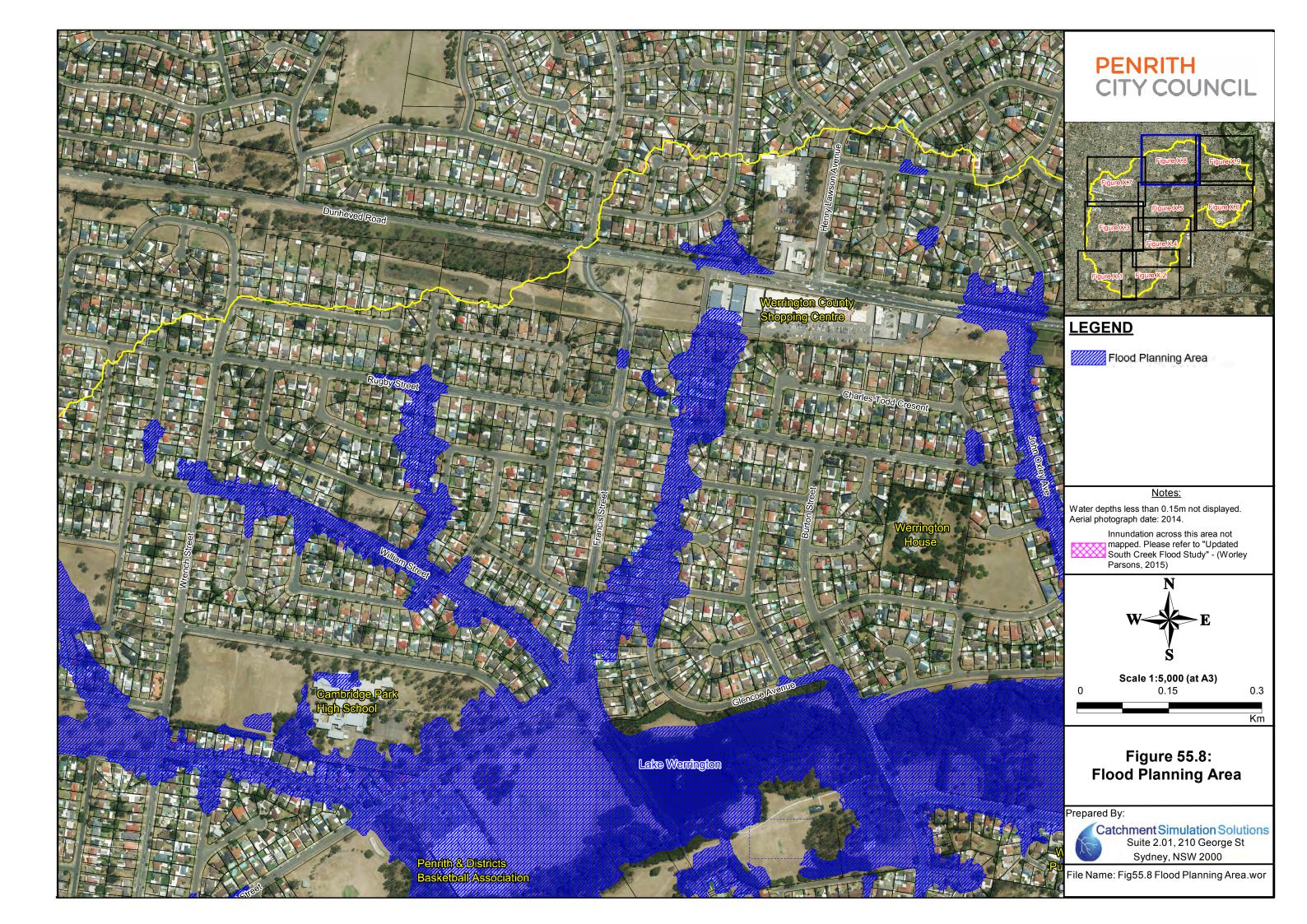
# **Figure 55.6:** Flood Planning Area

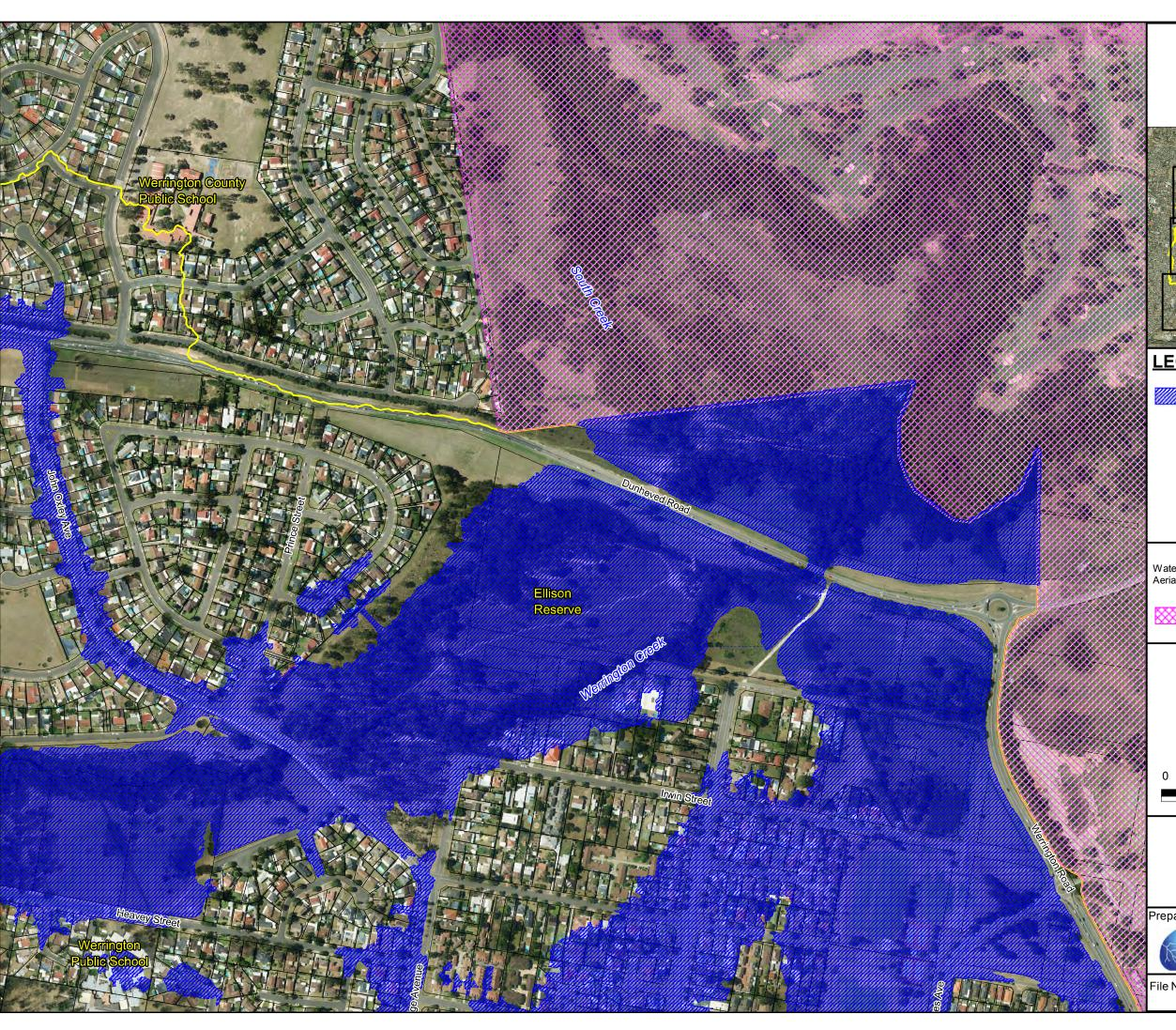
Prepared By:



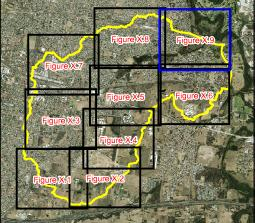
File Name: Fig55.6 Flood Planning Area.wor



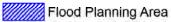




# PENRITH CITY COUNCIL



## **LEGEND**



#### Notes:

Water depths less than 0.15m not displayed. Aerial photograph date: 2014.

Innundation across this area not mapped. Please refer to "Updated South Creek Flood Study" - (Worley Parsons, 2015)



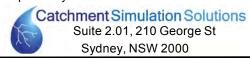
Scale 1:5,000 (at A3) 0.15

0 0.15

Figure 55.9: Flood Planning Area

0.3

Prepared By:



File Name: Fig55.9 Flood Planning Area.wor